

Quible & Associates, P.C.

ENGINEERING • ENVIRONMENTAL SCIENCES • PLANNING • SURVEYING
SINCE 1959

P.O. Drawer 870 Kitty Hawk, NC 27949 Phone: 252-491-8147 Fax: 252-491-8146 web: auible.com

March 28, 2024

Mr. Jason Litteral,

Currituck County Development Services Department

Planning & Zoning Division

153 Courthouse Road, Suite 110

Currituck, NC 27929

Re:

Conditional Rezoning Application

West Beach Properties

West Beach Properties, LLC and Currituck Waterfront Business Park, LLC

PIN# 007100000260000, 00710000027B0000, 0071000027A0000, 0071000026A0000 and

0071000077A0000

Coinjock, Currituck County, NC

Mr. Litteral,

On behalf of West Beach Properties, LLC and Currituck Waterfront Business Park, LLC (Mr. Greg Conn), Quible & Associates, P.C. hereby submits for your review the enclosed Conditional Rezoning application package for the above referenced project.

The owner is proposing to conditionally rezone the subject parcels from General Business (GB) to Conditional Light Industrial (LI) zoning for the purpose of creation of a storage and sales facility for rock and other earthen materials (access by barge from the AlWW and truck- Parcels 1-5) in addition to storage of boats, RVs, equipment and contractor services (Parcel 6). If successfully conditionally rezoned, the proposed project will be designed in compliance with the Currituck County UDO under the LI zoning district requirements and all other Local and State criteria.

The following documents are included and shall be considered part of this submittal package:

- One (1) original and One (1) copy of the Complete Conditional Rezoning Application;
- Application fee in the amount of \$335 (\$200 + \$5 x 27 ac) made payable to "Currituck County";
- Two (2) copies of the Community Meeting Report;
- Two (2) copies of the Conceptual Development Plan;
- Two (2) copies of architectural building type images:
- Two (2) copies of 2016 Boundary Survey (Lots 1-5) and associated NCDOT r-o-w abandonment documents;
- One (1) PDF digital copy of the complete Conditional Rezoning application package.

Please review the enclosed application and do not hesitate to contact us at 252.491.8147 or brubino@quible.com if you have any questions, concerns, or requests for additional information.

Sincerely,

Quible & Associates, P.C.

Brian Rubino

Cc: Greg Conn



Conditional Rezoning

Review Process

Pre-Application Conference

Community Meeting

Application and Conceptual Development

Determination of Completeness

TRC Review and Report

Planning Board Meeting / Recommendation

Public **Notification**

> Schedule Meeting and Hearing

Board of Commissioners Hearing / Decision

Notice of Decision

Update Zoning

Map

Conditional Rezoning

Contact Information

Currituck County Planning and Community Development 153 Courthouse Road, Suite 110 Currituck, NC 27929

Fax:

Phone: 252.232.3055

252.232.3026

Website:

www.co.currituck.nc.us/departments/planning-community-development

Step 1: Pre-application Conference

The purpose of a pre-application conference is to provide an opportunity for the applicant to determine the submittal requirements and the procedures and standards applicable to an anticipated development application. A pre-application conference is also intended to provide an opportunity for county staff to become familiar with, and offer the applicant preliminary comments about, the scope, features, and impacts of the proposed development, as it relates to the standards in the Unified Devlopment Oridinance (UDO).

The applicant shall submit conceptual drawings that show the location, general layout, and main elements of the development to be proposed as part of the application to the Planning and Community Development Department at least three business days before the pre-application conference.

Step 2: Community Meeting

The purpose of the community meeting is to inform owners and occupants of nearby lands about the application for a conditional rezoning that is going to be reviewed under the UDO, and to provide the applicant an opportunity to hear comments and concerns about the application as a means of resolving conflicts and outstanding issues, where possible.

Community meetings are opportunities for informal communication between applicants and the owners and occupants of nearby lands, and other residents who may be affected by the application.

The community meeting shall comply with the following procedures:

Time and Place

The meeting shall be held at a place that is convenient and accessible to neighbors residing in close proximity to the land subject to the proposed conditional rezoning.

Notification

- Mailed Notice
 - The applicant shall mail notice of the meeting a minimum of ten days in advance of the meeting to the Planning Director and to:
 - All owners of the land subject to the application;
 - All owners of land within 500 feet of the property lines of land subject to the application (including owners of land located outside the county) whose address is known by reference to the latest ad valorem tax records; and
 - iii. Commanders of military bases located within five miles of the subject application when the development proposal affects the type of uses allowed.



Quible & Associates, P.C.

ENGINEERING • ENVIRONMENTAL SCIENCES • PLANNING • SURVEYING
SINCE 1959

July 3, 2023

P.O. Drawer 870 Kitty Hawk, NC 27949 Phone: 252-491-8147 Fax: 252-491-8146 web: guible.com

Mr. Jason Litteral
Currituck County Planning and Community Development
153 Courthouse Rd., Suite 110
Currituck, NC 27929

RE: Community Meeting Report

West Beach Properties, LLC Conditional Rezoning Application Community Meeting PIN Nos. PIN# 007100000260000, 00710000027B0000, 0071000027A0000, 0071000026A0000 and 0071000077A0000

Coinjock, Currituck County, NC

Mr. Litteral.

A community meeting for the proposed Conditional Rezoning Permit Application of the above referenced parcels in Coinjock, Currituck County was held on Tuesday, June 27, 2023 at 6:00 p.m. at The Currituck County Library in Barco. The meeting was conducted by Quible & Associates, P.C. (Quible) on behalf of Mr. Gregory Conn with West Beach Properties, LLC, the applicant, with representatives from Currituck County and members of the local community in attendance as well.

Purpose

The purpose of the meeting is to inform the community of Mr. Conn's intention to conditionally rezone the above referenced parcels from General Business (GB) to Light Industrial (LI). It was explained that the Applicant proposes to develop the five existing parcels located off of Waterlily Road into an outdoor storage and sales facility, with a barge landing and contractor services (with associated infrastructure).

Meeting synopsis

The community meeting presentation documents were set up within the Barco Library by 6:00 PM. The Barco Library was open to the public and attendees arrived for the community meeting to start at 6:00 PM. An "Open House" viewing of the Proposed Rezoning Sketch Plan exhibits, along with meeting agendas, CAMA Wetland Determinations, Rezoning Applications, surrounding property owner notification letters, County Application Review Process and Procedures, and County Application Submittal Schedule were available to the public. The Proposed Rezoning Sketch Plan exhibit and Architectural Rendering exhibit were mounted on a poster board placed on an easel for ease of viewing.

As attendees arrived, they were asked to provide their contact information on the sign-in sheet at the check in table and to review the meeting agendas provided. Additionally, attendees were advised to please utilize the contact information provided on the community meeting agenda to remit comments either via email or telephone.

Community Meeting Report
Conditional Rezoning Application
PIN Nos. PIN# 007100000260000, 00710000027B0000, 0071000027A0000, 0071000026A0000, 0071000077A0000
June 27, 2023

At 6:00 PM a presentation of the proposed rezoning for the subject parcels was provided by Quible & Associates, P.C. and Mr. Gregory Conn. The meeting agendas were distributed, and the signin sheet was routed throughout the room for attendees to sign. The presentation covered items in the agenda and other informational items related to past and present uses, and conditions of the subject properties. The community attendees were encouraged to ask questions throughout the meeting.

Quible & Associates (Brian Rubino, P.G.) began with a brief discussion about the notification error which prevented the originally scheduled community meeting of June 6th, 2023, from occurring. Mr. Rubino then led into County procedures for reviewing and approving the proposed conditional rezoning application and provided a conceptual schedule of events. Other regulatory review agencies with associated required permits and approvals were discussed as well.

The parcels proposed for rezoning were described and identified on the exhibits. The proposed development of an outdoor storage and sales facility with a barge landing and contractor services was described as an allowable use with the current Currituck County UDO LI zoning. Brian Rubino and Mr. Gregory Conn then went into further detail of the vision of the proposed parcels.

Throughout the presentation, the floor was open for questions and comments from the audience. Comments and questions received during the meeting were as follows:

- A question was raised about what materials were proposed to be stored on site and Mr.
 Conn responded that aggregate and rip-rap stone was intended to be stored on site. Mr.
 Conn also stated that it was possible that agricultural lime could be stored on site as well.
 He explained that materials would arrive to the site by barge, and would leave by truck.
- 2. An attendee inquired as to whether Mr. Conn would be responsible for maintaining the road which delivery trucks are intended to travel to and from the subject property. Brian responded that the access road is publicly owned by NCDOT, and that they are responsible for maintaining the road. Additionally, a concern was raised about vehicular congestion and wait times on Waterlily road, for vehicles turning left on Caratoke Highway.
- 3. A question was raised about whether the truck traffic in Currituck County and in the vicinity of the subject property would increase. Mr. Conn responded that most likely there would be a net decrease of truck traffic in the County as a whole since trucks would not need to travel as far, such as Rocky Mount, to obtain materials. Mr. Conn further responded that he estimates approximately 3,000 tons of material to be delivered by barge per week, which is equal to 120 trucks per week. This could roughly equate to 2.4 trucks per hour, during working hours.
- 4. A question was raised about whether a private, separate entrance to the subject properties could be added from the Intracoastal Waterway Bridge. Brian and Mr. Conn both discussed that due to the presence of wetlands and the steep slopes along the highway right-of-way on the bridge approach, that this option was not feasible.
- An attendee asked whether wetlands were present on the 26 acres of Mr. Conn's property. Brian directed the answer to the available display materials to show the existing

Community Meeting Report
Conditional Rezoning Application

PIN Nos. PIN# 007100000260000, 00710000027B0000, 0071000027A0000, 0071000026A0000, 0071000077A0000 June 27, 2023

wetland conditions on the subject parcels and later responded that wetlands comprised approximately 2/3 to 3/4 of the subject property.

- 6. A question was raised about whether the barges will leave empty, or whether they will leave with materials on them. Mr. Conn responded that the barges intend to leave empty, and that leaving with other materials (such as trash) had not been previously discussed. The only potential export could be grain, but that is not currently proposed.
- 7. A question was raised about what exactly the purpose of the meeting being held was. Jason Literal (Currituck County) explained that the purpose of the meeting was to inform the community of the applicant's intention to rezone the subject parcels from GB to LI, and that this conditional rezoning meeting was a required part of the application process.
- 8. A question was raised about whether dump trucks or storage materials could generate dust during storage or transport. The applicant responded that water could be used to address excessively dry conditions.
- 9. An attendee asked whether the proposed development would require a significant amount of water. Mr. Conn responded that the proposed development would use approximately the same amount of water as a single family home, and identified the building to which water would be extended to.
- 10. A question was raised asking how far materials would be stored away from the water. Mr. Conn responded that materials would be placed as close to the water as possible after all applicable CAMA setbacks and requirements were met.
- 11. An attendee asked if any toxic material or residue could be introduced by the proposed development. Mr. Conn responded that the materials are not toxic in nature, and that no toxic waste was anticipated with the development. Additionally, it was discussed that the canal is measured to be deep enough to pass barges with enough clearance, so that the bottom profile remains undisturbed.
- 12. A question was raised that if the subject properties were rezoned to LI, what would that mean for the future of the subject area? Mr. Litteral with Currituck County responded by saying that this would be conditionally rezoned to LI, meaning that the conditions would be special to the property and that any future property owners would need to go through the conditional rezoning process should another use be proposed.
- 13. An attendee inquired what the Currituck County Planning Board considers when approving a change in zoning. Mr. Litteral explained that the County has a land use plan that they reference, and that the proposed zoning would need to meet the requirements of the adopted land use plan.
- 14. A question was raised about whether the Army Corps of Engineers has signed off on the required permits to perform this work. Brian responded saying that yes, the Army Corps have signed off on the wetland delineation, but that they have not signed off on any of the other permits required to build as of this time.

Community Meeting Report
Conditional Rezoning Application
PIN Nos. PIN# 007100000260000, 00710000027B0000, 0071000027A0000, 0071000026A0000, 0071000077A0000
June 27, 2023

- 15. An attendee asked how Mr. Conn planned to preserve the graveyard and head stones that exist on the subject property. Mr. Conn responded that he routed the property fence around the graves so that they may be preserved.
- 16. A question was raised concerning whether the provided information would be public. Brian responded by saying that once the application is submitted to the County for review, it becomes part of the public domain.

Upon the conclusion of the discussions, Mr. Conn took time to address citizen comments and to review displayed material. Attendees were again reminded that any further questions or comments not addressed at the meeting can be forwarded to Quible & Associates and the meeting was adjourned.

Copies of all handouts, exhibits, and other documents available at the meeting are provided in attachments to this document.

Please do not hesitate to contact me at (252) 491-8147 or ctambone@quible.com should you have any questions and/or concerns.

Sincerely,

Quible & Associates, P.C.

Christiana Tambone, PMP

cc: file

West Beach Properties, LLC



Community Meeting for the Conditional Rezoning – Waterlily Road Coinjock, Currituck County, NC

June 27, 2023

AGENDA

1. General Introduction

- a. Quible & Associates, P.C.
- b. Gregory Conn, Applicant
- c. Currituck County

2. Property Location/Facts

- a. PIN# 007100000260000
- b. PIN # 00710000027B0000
- c. PIN # 0071000027A0000
- d. PIN # 0071000026A0000
- e. PIN# 0071000077A0000
- f. Total combined lot area = +/- 1,168,812.9 SF (26.8 AC)
 - i. Prior land use: historically, these parcels were used as boat basins for commercial activity along the Atlantic Intracoastal Waterway Coinjock Land Cut. There are existing boat basins and a former fish house on two of the parcels, which is evident of this time. Additionally, historically, a gas station once in service for use by boats has been demolished, and a service road for these activities has been abandoned by NCDOT.
 - ii. Current Land Use: The subject parcels are mostly undeveloped with remnants of prior commercial or industrial activity. A structure (aforementioned fish house) exists on one parcel while bulkheads exist on an adjacent parcel.
 - iii. Site Zoning: All parcels are currently zoned General Business (GB) and are proposed to be conditionally rezoned to Light Industrial (LI)

3. Community Meeting Purpose

- a. Informal informational meeting regarding Applicant's request to Rezone GB property to LI for development of an outdoor storage and sales facility, with a barge landing and contractor services (with associated infrastructure).
- b. Opportunity to hear comments and concerns as a means of resolving conflicts and issues, where possible.
- c. Opportunity to consider ways of improving the project to better serve the community.



4. Development Proposal

a. Rezone GB property to LI for development of an outdoor storage and sales facility, with a barge landing and contractor services (with associated infrastructure).

5. Applicant Submittal Timeline

- a. Application Submittal Deadline 07/27/2023
- b. TRC Meeting 08/09/2023
- c. Planning Board Meeting 10/10/2023
- d. Board of Commissioners Meeting 11/06/2023

6. Questions & Comments

- Quible & Associates, Owner and County will be available to answer questions and comments
- b. Comments can be provided in writing on Comment Forms provided or they can be sent to Christiana Tambone, Quible & Associates, P.C. by email at ctambone@quible.com, phone at 252-491-8147 or by mail addressed to Quible & Associates, P.C. 8466 Caratoke Highway Powells Point NC 27966.



Conditional Rezoning, Waterlily Road Coinjock, Currituck County, North Carolina

Quible & Associates Project No. 21040.1

The Following Persons Were in Attendance of the Community Meeting on June 27, 2023

Web: www.quible.com			
# Name	Company / Organization / Address	Telephone No.	Fax No. Email
1. Christiana Tambone	e Quible & Associates	252 491 8147	ctambone@quible.com
2. Brian Rubint	Quible & Associates	252 491 8147	brubino Quible con
3. Gregory Conn	•		1
4. Mary Conn			
5. Libby Lytle			FTR fir 1 810@Yanov: Cu
6. Carrie Christ			carriechrist@ver
7. Mitchell Finch	Ayd (ut, NL 27914		
8. Alex Spencer	t .	9/42413164	W. Spencea 476 B gma
9. Rebecca Leousis		252.7222120	becky-leousis egmo
10. Cathy Forbes	Coinjost NC		
11. Iris Meekins	Coinjock NC		
12. BOB MARRION	d (252 599-3466	branian@gnail.com
13. ELAINE MARRION	()	157-407-0705	emarrianeg mail.com
14. Greg Struble	P	751 572-050	>6 sissal4c gmai
15. Kim PARRISH	Conjocki	252 339 6569	Kin parrich OLOUD AND
16. Jachie Pyer	rs "	252-619-7188	jaxz back@pho
17. Chet Moore	COINTOCK	757-576-1161	Chester. Moorejii@od
18. Suzanne Cartes	4	252 - 642 - 7892	<u> </u>



Conditional Rezoning, Waterlily Road Coinjock, Currituck County, North Carolina Quible & Associates Project No. 21040.1

The Following Persons Were in Attendance of the Community Meeting on June 27, 2023

	Fox: (ZDZ) 491-0140 Web: www.qulble.com			
#	Name	Company / Organization / Address	Telephone No. Fax	x No. Email
19.	Phyllin Forbes	COINJOCK, NC	252-453-2331	
20.	Michelle Eden	Cointack 365WAlack	4 757.708.8578	longlastasa Cuail.
21.	PrAdot Acrell	11	111114	
22.	Amande Gelves	Walishly	814.820-1502	amendek galucos Camail
23.	Sarah Miles	COINTOCK		0
24.	JASON LITTERAL	CHARITUCK COUNTY	252-232-6052	javan, litteral e currite de court
25.	Judy Berry	curritude county	a53-45-8521	
26.	C/el Holmes	COINTOCK	252-453-2533	
27.	Sue Holmes	287 Waterlily Rd, Coinjac	K 252-453-2533	obxsuesue@embarg
28.	Russ & Vonnie Ha	nom 940 waterlily Rd, Coi	njock	Soundbear eg mail.
29.	Kathryn Bell	1359 Water lily Rd Coinig		Kathyub@mac.com
30.	Tony Bell	1359 Waterlik RD Cois	pt 910-977-7511	SgmHoellanc. To com
31.	Scott Benjan	1149 Waterly Rd.	313 333 4506	Gamco. 23434 DGMAIL
32.	Judy Jones	947 Waterlily Rd		Obxlegalasstoyahoo.com
33.	Porothy Jones	947 Waterlity Rd	Tr ic ii	
34.	Richard Chinton	1313 World filly Del	703-850 73/5	Clinton ruc@as/
35.		/		
36.	<u>.</u>			



PLANNING & ZONING – APPLICATION SUBMITTAL SCHEDULE									
RECOMMENDED PRE-APPLICATION	APPLICATION SUBMITTAL	TRC MEETING	TRC COMMENTS TO	TRC REVISIONS	PLANNING BOARD MEETING	BOC MEETING	PLANNING BOARD MEETING	BOC MEETING	BOC MEETING
MEETING WEEK	DATE	WEETING	APPLICANT	DEADLINE	Text Amendments	Text Amendments	Rezonings	Preliminary Plats/ Special Use Permits	Rezonings
1/15/2024	1/25/2024	2/14/2024	2/15/2024	2/22/2024	3/12/2024	4/1/2024	4/9/2024	4/15/2024	5/6/2024
2/12/2024	2/22/2024	3/13/2024	3/14/2024	3/28/2024	4/9/2024	5/6/2024	5/14/2024	5/20/2024	6/3/2024
3/18/2024	3/28/2024	4/10/2024	4/11/2024	4/25/2024	5/14/2024	6/3/2024	6/11/2024	6/17/2024	7/1/2024
4/15/2024	4/25/2024	5/8/2024	5/9/2024	5/23/2024	6/11/2024	7/1/2024	7/9/2024	7/15/2024	8/5/2024
5/13/2024	5/23/2024	6/12/2024	6/13/2024	6/27/2024	7/9/2024	8/5/2024	8/13/2024	8/19/2024	9/3/2024
6/17/2024	6/27/2024	7/10/2024	7/11/2024	7/25/2024	8/13/2024	9/3/2024	9/10/2024	9/16/2024	10/7/2024
7/15/2024	7/25/2024	8/14/2024	8/15/2024	8/22/2024	9/10/2024	10/7/2024	10/8/2024	10/21/2024	11/4/2024
8/12/2024	8/22/2024	9/11/2024	9/12/2024	9/26/2024	10/8/2024	11/4/2024	11/12/2024	11/18/2024	12/2/2024
9/16/2024	9/26/2024	10/9/2024	10/10/2024	10/24/2024	11/12/2024	12/2/2024	12/10/2024	12/16/2024	1/6/2025
10/14/2024	10/24/2024	11/6/2024	11/7/2024	11/14/2024	12/10/2024	1/6/2025	1/14/2025	1/20/2025	2/3/2025
11/4/2024	11/14/2024	12/4/2024	12/5/2024	12/12/2024	1/14/2025	2/3/2025	2/11/2025	2/17/2025	3/3/2025
12/2/2024	12/12/2024	1/8/2025	1/9/2025	1/23/2025	2/11/2025	3/3/2025	3/11/2025	3/17/2025	4/7/2025
1/13/2025	1/23/2025	2/12/2025	2/13/2025	2/27/2025	3/11/2025	4/7/2025	4/8/2025	4/21/2025	5/5/2025

Applications to be reviewed by the Technical Review Committee (TRC), Planning Board (PB), and Board of Commissioners (BOC), must follow the specified submittal schedule. Submittal deadlines are firm and shall not be waived. To avoid late or incomplete submissions, it is recommended that an applicant submit all required materials in advance of the submittal deadline date. An appointment with the Planning and Inspections Department - Planning & Zoning Division, is necessary for all application submittals with an appointment deadline of 12:00 PM.

Representative Architectural Building Type Images West Beach Properties



Sales Office Example



Sales Office Example

Representative Architectural Building Type Images West Beach Properties



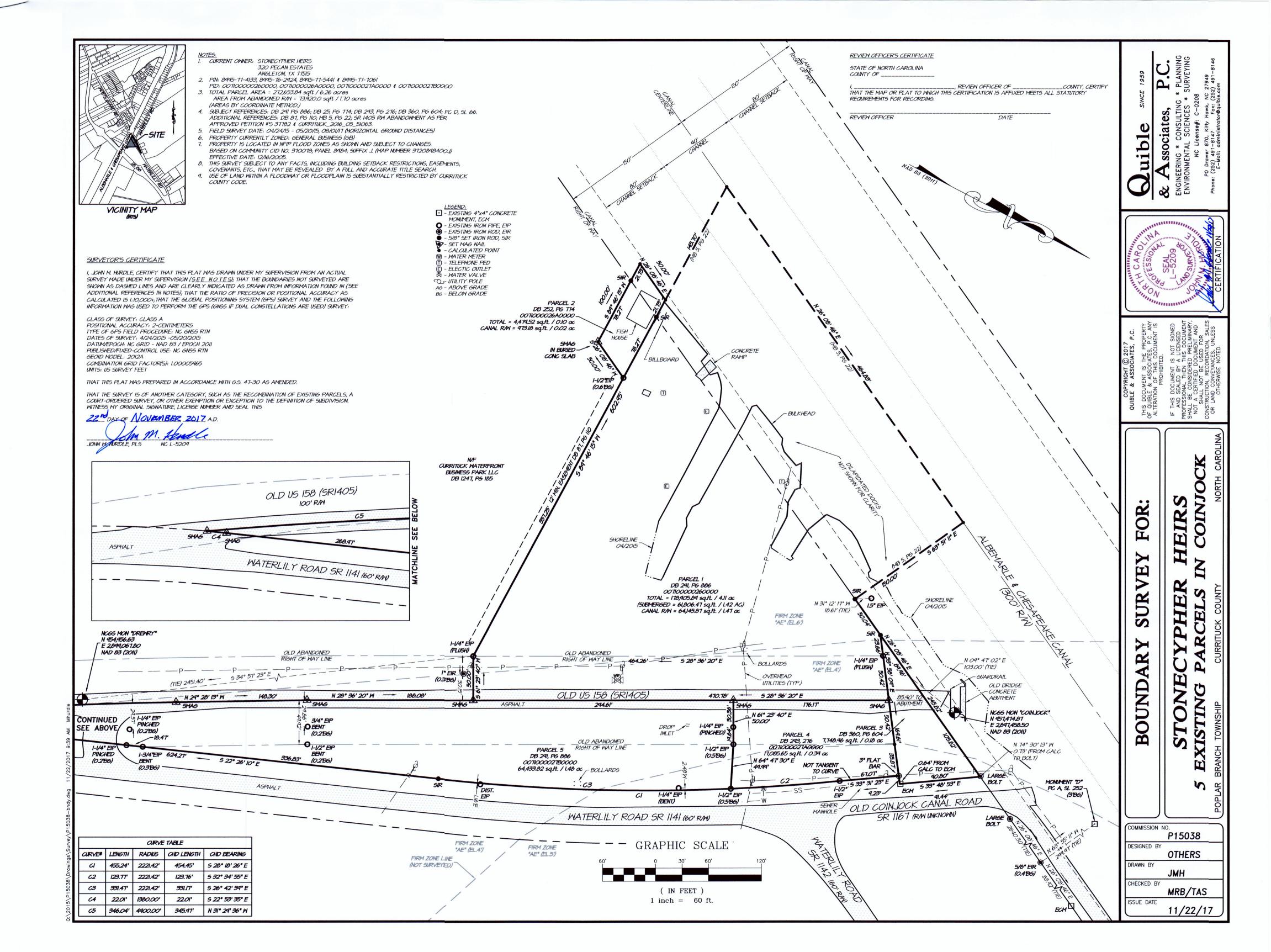
Storage and Contractor Services Example



Storage and Contractor Services Example



Storage and Contractor Services Example





PAT McCRORY Governor NICHOLAS J. TENNYSON Secretary

August 3, 2016

Deloise L. Stonecypher Heirs C/o Sheree McCartney, Executor 320 Pecan Estates Drive Angleton, TX 7715

County: Currituck

Subject: Deletion of Road in Waterlily

SR 1405 Old US 158

Dear Ms. McCartney,

Your name was listed as the contact person on the above petition for Secondary Road Abandonment, and we are pleased to inform you that the above road has been removed from the State Highway System. This abandonment was approved by the North Carolina Board of Transportation at the Board Meeting of May 5, 2016.

Of course it will be impossible to notify all of the petitioners regarding the removal of this road, and I would personally appreciate it if you would tell the interested persons for me. If you have any questions feel free to notify our office.

Sincerely,

Randy W. Midgett, PE District Field Engineer

Phone: (252)331-4737; Fax: (252)331-4739

Attachments

Cc: M.K. Fearing J.D. Jennings, PE

Ronnie Sawyer Dan Scanlon County Manager Mark Stefanik, Superintendent



STATE OF NORTH CAROLINA DEPARTMENT OF TRANSPORTATION

NICHOLAS J. TENNYSON PATRICK McCrory May 16, 2016 GOVERNOR SECRETARY

MEMORANDUM TO: Mr. J.D. Jennings, PE (acting)

Division Engineer

Division 1

Mr. John C. Farley, GISP, CPM FROM:

Manager

Geographic Information Systems Unit

SUBJECT: 2016 District 1 Road System Changes

The GIS Unit's Data Conversion Group has been authorized to make the changes indicated below to the state road system. We request that you update the related maps and files in your offices and install appropriate road number signs, if necessary. If our system changes do not conform to the actual conditions in the field, please return this memorandum with recommendations.

Petition	County	Approval Date
CURRITUCK_2016_05_51063	CURRITUCK	5/5/2016

Questions or comments about changes should be referred to the GIS Help Desk at GISHelp@ncdot.gov. Thank you for your assistance.

JCF

cc: BSIP

Bridge Maintenance Division Right of Way

IMG

Pavement Management

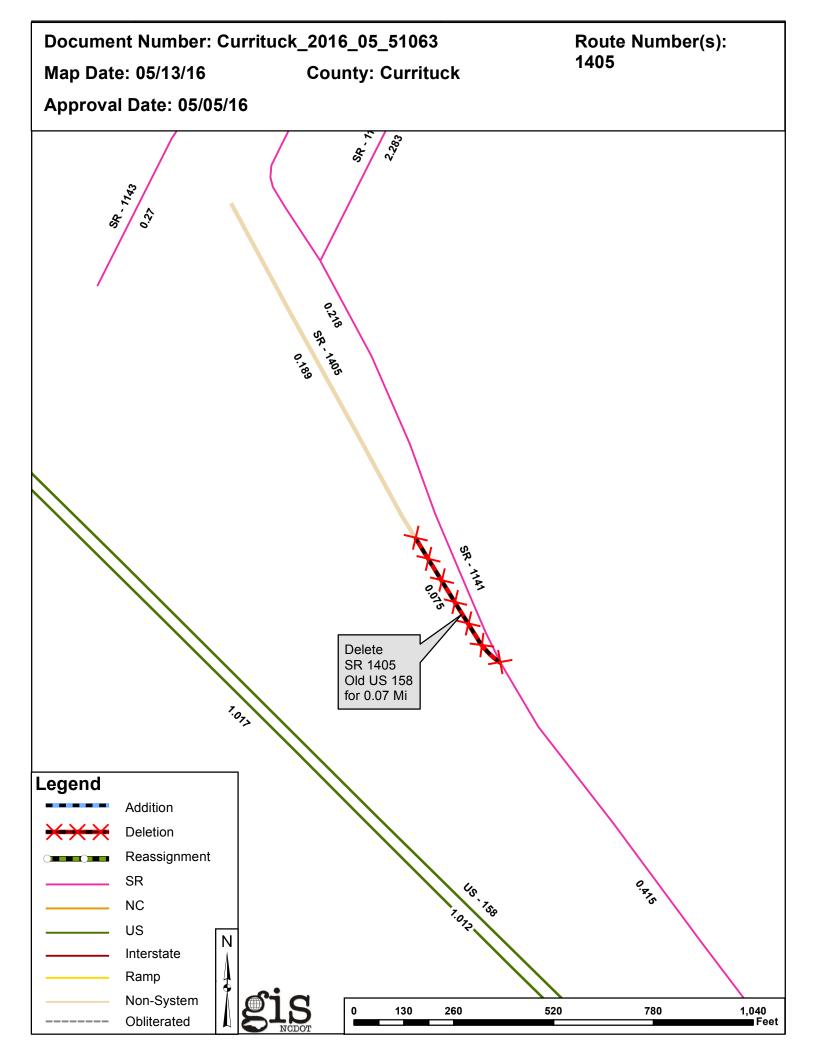
Permit Unit

State Road Maintenance Traffic Engineering Traffic Surveys



2016 ROAD SYSTEM CHANGES

PETITION	COUNTY	APPROVAL DATE	ROUTE NUMBER	PORTION REASSIGNED	STREET NAME	LENGTH (miles)	TYPE OF CHANGE	REMARKS (See Attached Map)
CURRITUCK_2016_05_5106 3	CURRITUCK	5/5/2016	SR 1405		OLD US 158	0.07	SYSTEM DELETION VIA PETITION	





STATE OF NORTH CAROLINA DEPARTMENT OF TRANSPORTATION

P. O. Box 1405 Elizabeth City, NC 27906-1405 (919) 338-5131

June 15, 1992

DIVISION OF HIGHWAYS

WILLIAM G. MARLEY, JR., P.E. STATE HIGHWAY ADMINISTRATOR

THOMAS J. HARRELSON SECRETARY

JAMES G. MARTIN

GOVERNOR

MEMORANDUM TO:

C. O. White, P.E.

Division Engineer - Division One

FROM:

C. E. Lassiter, Jr., P.E.

District Engineer - District One

SUBJECT:

Proposed Deletion of a Portion of SR 1405 -

Old US 158 - Currituck County

Please find attached Forms SR-3, SR-5, and other supporting data recommending the deletion of a portion (approximately 950 ft.) of the above mentioned road from the State Maintained System.

We request that you review this submittal for further approval at the next Board of Transportation Meeting.

If additional information is needed, please advise.

CEL/aih

Atta.

Cc: Mr. Philip Godwin

Mr. T. C. Tilley Mr. Randy Langley

NORTH CAROLINA STATE DEPARTMENT OF TRANSPORTATION DIVISION OF HIGHWAYS SECONDARY ROAD ABANDONMENT INVESTIGATION REPORT

County Currituck Co. File N Township Poplar Branch Div. File	No Date06-15-92
Number of homes having entrances into rother uses having entrances into road Is the road a school bus route? Average Daily Traffic Count (estimated) Date of last State maintenance performed Is the road a mail route? Is a petition for this request attached Is the County Commissioners' Approval and If not, give reason	Type I-2 Condition Fair - Poor road 1 1 Recreational Facility No 20 ed Fall - 1989 Yes 1? Yes
	ewed and approved by
(Do not write in this space - For use of Planning and Research Department)	(Do not write in this space - For use of Secondary Roads Department) Petition No.
	(Do not write in this space - For use of Planning Department)



COUNTY OF CURRITUCK

DISTRICT 1 OFFICE

RESOLUTION

REQUEST FOR ABANDONMENT TO STATE MAINTAINED SECONDARY ROAD SYSTEM

NORTH CAROLINA COUNTY OF CURRITUCK

WHEREAS, the attached petition has been filed with the Board of County Commissioners of the County of Currituck requesting that the described road be abandoned from the state maintained system, and

WHEREAS, the Board of County Commissioners is of the opinion that the requested area should be abandoned,

NOW, THEREFORE, BE IT RESOLVED by the Board of County Commissioners of the County of Currituck that the Division of Highways, North Carolina Department of Transportation, is hereby authorized to abandon approximately ft/miles at Ild US Aug 158 - Coinsel - Mapattache of Secondary Road from the state maintained system, in accordance with Department of Transportation Form SR-3 enclosed.

CERTIFICATE

The foregoing resolution was duly adopted by the Board of County Commissioners of the County of Currituck at a meeting on the 16 day of March, 1992.

WITNESS my hand and official seal this the 18 day of 11 arch 19 92

County of Currituck

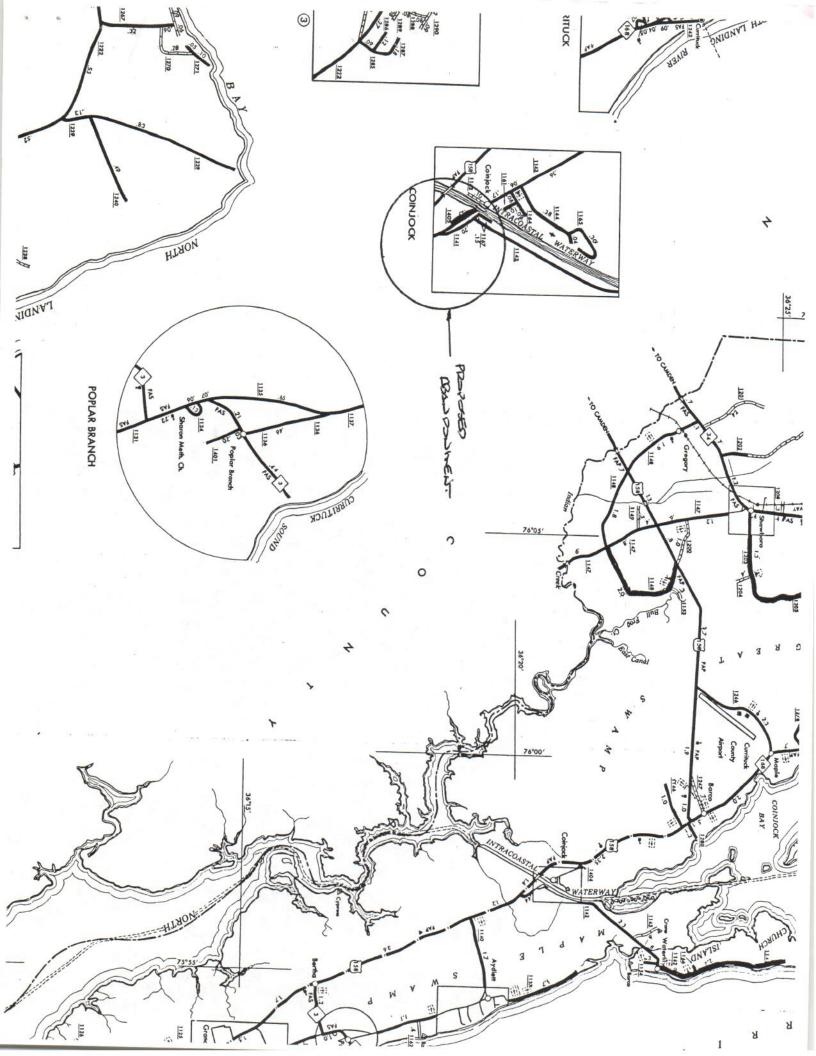
NORTH CAROLINA STATE DEPARTMENT OF TRANSPORTATION DIVISION OF HIGHWAYS ABANDONMENT PETITION

North Carolina	
County ofCURRITUCK	
Petition request for the abandonment Maintained System.	of Secondary Road/Old US Hwy from the State
We the undersigned, being all or in <u>Currituck</u> County do hereby and Department of Transportation to aband	f the property owners on Secondary Road Old US Hwy request the Division of Highways of the 158 don the road from the State Maintained System.
NAME PROPE	ERTY OWNERS ADDRESS
Robert C. Stonecypher	P.O. Box 13388, Chesapeake, VA 23325

Form SR-3 (6-78)

INTRACOGRAL WORTERWAY 50 1167 SR 1142 Br.

PROPOSED ROOD ABADDONNEST OF 950 FT OD 52 1405 -DLD US 150 (SOUTH) - CONDIDER - CORRITOCK CONDITY



1-13-93

TO: T.C., CANDY FROM: WEIL



JAN 13 1993

DISTRICT E OFFICE

STATE OF NORTH CAROLINA DEPARTMENT OF TRANSPORTATION P.O. BOX 25201

RALEIGH 27611-5201

12-1-92

DIVISION OF HIGHWAYS

WILLIAM G. MARLEY, JR., P.E. STATE HIGHWAY ADMINISTRATOR

JAMES G. MARTIN GOVERNOR

THOMAS J. HARRELSON SECRETARY

MEMORANDUM TO:

Mr. C.O. White, P.E.

Division 1

FROM:

E.R. Shuller, P.E.

GIS Director

SUBJECT:

Change Secondary Road Numbers

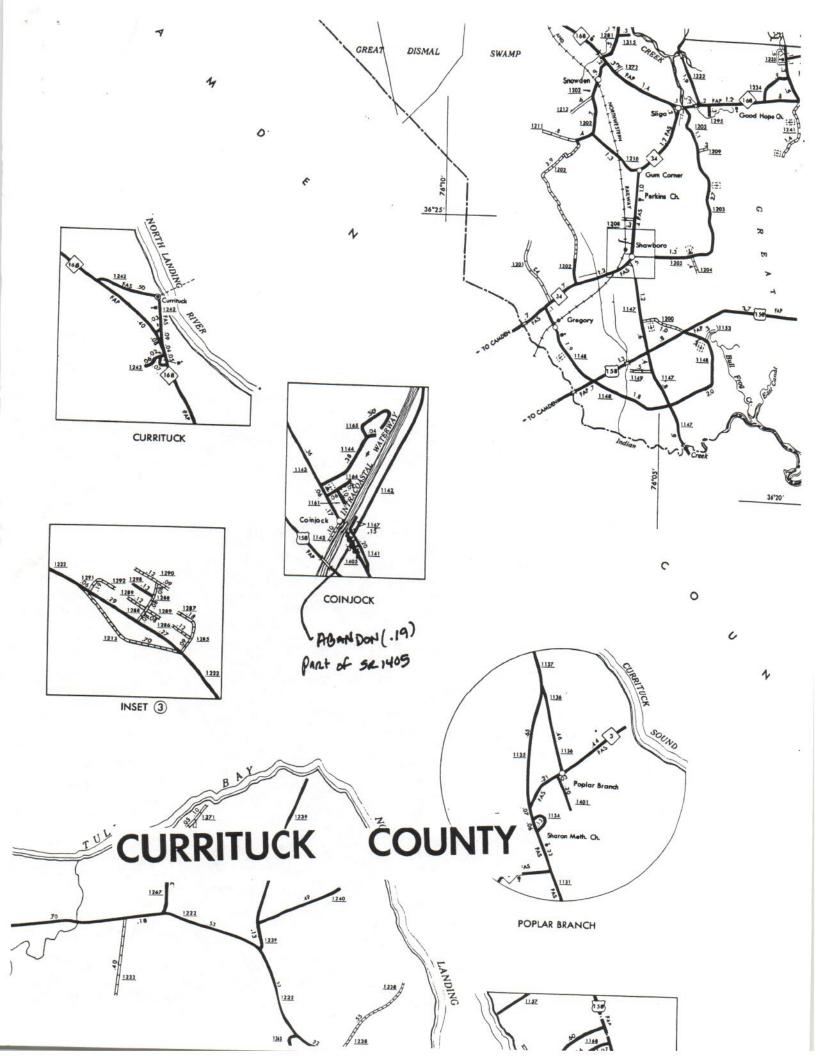
We have been authorized to make the following changes in Secondary Road Numbers on County Maps as indicated below. We request that you make similar changes on your file maps in Division and District, and have the necessary changes made by your sign supervisor on the ground. We are changing our basic county maps accordingly. If our plan does not fit actual ground conditions, please return this with a letter of explanation and recommendations.

county <u>Currituck</u>	Old Numbers
Petition No. 37782	New Numbers
Board Approval Miles County Map 19 Miles Report Date G-(5-92	Cancel Numbers SR 1405 Gart of System Addition System Deletion
Road Name Date of Approval 11-4-92 Remarks:	Number Reassignment (See Map)
ERS/car	

CC: Bridge Department

Traffic Engineering

Right of Way





STATE OF NORTH CAROLINA DEPARTMENT OF TRANSPORTATION

P. O. Box 1405 Elizabeth City, NC 27906-1405 (919) 331-4737

November 16, 1992

DIVISION OF HIGHWAYS

WILLIAM G. MARLEY, JR., P.E. STATE HIGHWAY ADMINISTRATOR

Petition: 37782
County: Currituck
Re: Abandonment-Portion
of SR 1405 - 950'

Mr. Robert C. Stonecypher P. O. Box 13388 Chesapeake, VA 23325

Dear Mr. Stonecypher:

JAMES G. MARTIN

GOVERNOR

THOMAS J. HARRELSON

SECRETARY

This is to advise that 950 ft. of SR 1405, Old US 158 South in Currituck County was abandoned from the State Highway System by the Board of Transportation at the Board Meeting of November 6, 1992.

If additional information is needed, please advise.

Yours very truly,

C. E. Lassiter, Jr., P.E. District Engineer

Cc: Mr. Jack Murdock
Mr. Philip Godwin
Mr. C. O. White
Board of Commissioners
School Superintendent