

# Board of Commissioners Agenda Packet

August 15, 2022

# Work Session-5:00 PM

Advisory Boards Review

Historic Corolla Park Playground & Maritime Museum

### 6:00 PM Call to Order

- A) Invocation & Pledge of Allegiance
- B) Ethics Awareness and Conflict of Interest Reminder
- C) Approval of Agenda

### Public Comment

Please limit comments to matters other than those appearing on this agenda as a Public Hearing. Public comments are limited to 3 minutes.

### **Commissioner's Report**

### County Manager's Report

# County Attorney's Report

### Public Hearings

- A) PB 22-10 Beach Buggy, LLC: Use Permit request for Auto Sales and Rental Use to sell low speed electric vehicles located at 5760 Caratoke Highway, Tax Map 84, Parcel 30E, Poplar Branch Township. Use permit public hearing for low speed electric vehicle sales, Caratoke Highway, Poplar Branch Twp.
- B) PB 21-21 Algonquin Subdivision: Request for a preliminary plat/special use permit for a 10-lot traditional subdivision located on Indian Kettle Road, Jarvisburg, Tax Map 109, Parcel 53F, Poplar Branch Township.

### New Business

- A) Ordinance Amending Section 10-64 of the Currituck County Code of Ordinances Providing for Issuance of User Permits to County Residents and Property Owners for the Operation of Utility Terrain Vehicles on the Beach
- B) Ordinance Amending the Code of Ordinances by Adding Section 12-70 Providing for the Penalty for Operating Golf Carts on Public Streets and Roads in Violation of Chapter 12, Article V, of the Code of Ordinances
- C) Resolution Authorizing Sole Source Purchase of Mueller/Hersey Water Meters from Water Works Supply, Inc. dba Water Works, Inc. through Sole Source Purchase Pursuant to NC G.S. §143-129(e)(6)
- D) Resolution Authorizing the Purchase with Install of New Railing by Art Graphics N Designs, Inc. Through Sole Source Purchase Pursuant to N.C. GEN. STAT. §143-129(e)(6)

# E) Board Appointments

- 1. Game Commission
- 2. Library Board of Trustees

# F) Consent Agenda

- 1. Budget Amendments
- 2. Surplus Resolution-2004 Dodge Durango
- 3. Personnel Policy Revisions
- 4. Public Works Department-Custodian Position
- 5. Job Descriptions-Travel & Tourism Positions
- 6. Approval Of Minutes-August 1, 2022

# **Closed Session**

Closed Session Pursuant to G.S. 143-318.11(a)(3) to preserve the attorney-client privilege; and, G.S. 143-318.11(a)(4) to discuss matters related to the location or expansion of industry or business within the County; and, G.S. 143-318.11(a)(5) to establish or instruct County staff concerning the position to be taken by the County in negotiating the price or other material terms of a contract for purchase of real property, PIN No. 0029000011C0000 located on West Gibbs Road, owned by Jerry L. Old and Juanita F. Pendleton, Trustee, to be used for any governmental purpose.

# <u>Adjourn</u>



Agenda ID Number - (ID # 3524)

Agenda Item Title: Advisory Boards Review

Submitted By: Leeann Walton - County Manager

Presenter of Item:

Board Action: Discussion

**Brief Description of Agenda Item:** 

Review status and activity of current advisory boards.

Potential Budget Affect: N/A

Is this item regulated by plan, regulation or statute? No

Manager Recommendation:



Agenda ID Number - (ID # 3523)

Agenda Item Title: Historic Corolla Park Playground & Maritime Museum

Submitted By: Leeann Walton - County Manager

Presenter of Item:

**Board Action:** Discussion

**Brief Description of Agenda Item:** 

Board discussion of Historic Corolla Park playground design and Maritime Museum hours of operation.

Potential Budget Affect: N/A

Is this item regulated by plan, regulation or statute? No

Manager Recommendation:



Agenda ID Number - (ID # 3499)

**Agenda Item Title:** PB 22-10 Beach Buggy, LLC: Use Permit request for Auto Sales and Rental Use to sell low speed electric vehicles located at 5760 Caratoke Highway, Tax Map 84, Parcel 30E, Poplar Branch Township.

Submitted By: Leeann Walton - County Manager

Presenter of Item:

Board Action: Action

**Brief Description of Agenda Item:** 

Use permit public hearing for low speed electric vehicle sales, Caratoke Highway, Poplar Branch Twp.

Is this item regulated by plan, regulation or statute? No

Manager Recommendation:



# STAFF REPORT PB 22-10 NC BEACH BUGGY, LLC USE PERMIT BOARD OF COMMISSIONERS JULY 18, 2022

APPLICATION SUMMARY	
Property Owner: 5752 Caratoke Highway, LLC	Applicant: NC Beach Buggy, LLC
Case Number: PB 22-10	Application Type: Use Permit
Parcel Identification Number:	Existing Use:
0084000030E0000	Vacant
Land Use Plan Classification: Limited Service	Parcel Size (Acres): 10.01 Acres
<b>Request:</b> Use Permit – Automobile Sales and Rental	Zoning: General Business

SURROUNDING PARCELS		
	Land Use	Zoning
North	Vacant	General Business
South	Vacant	General Business
East	Vacant	General Business
West	Vacant	Agriculture

# **APPLICANT NARRATIVE**

The purpose of the project is to build a showroom to showcase and sell low speed vehicles to the public.

# STAFF ANALYSIS

The applicant is requesting a use permit to establish a low-speed electric vehicle sales business in the General Business (GB) zoning district. This project previously received Major Site Plan approval as a retail use for golf cart sales. Subsequently, the applicant decided to include sales of low-speed vehicles which requires a use permit when located in the General Business zoning district. The use will be established in a new building that has been approved through Major Site Plan review but has yet to be constructed.

# COMMUNITY MEETING

A community meeting was held on April 20, 2022, at 5:30 pm at the subject property. No one from the community attended the meeting. Only the applicant and county staff were present. A summary of the community meeting is provided in the packet.

INFRASTRUCTURE	
Water	Public
Sewer	Septic
Landscaping	Landscaping will be installed according to the approved major site plan.

7.A.a

# RECOMMENDATIONS

# TECHNICAL REVIEW COMMITTEE

The Technical Review Committee recommends **adoption** of the use permit subject to the following conditions of approval:

- 1) The application complies with all applicable review standards of the UDO provided the following outstanding items are addressed:
  - a. The building design shall meet the requirements of the UDO
- 2) The conditions of approval necessary to ensure compliance with the review standards of the UDO and to prevent or minimize adverse effects of the development application on surrounding lands include:
  - a. The applicant shall work with staff to modify building elevations to preserve the aesthetics of the Corridor.

# USE PERMIT REVIEW STANDARDS

A use permit shall be approved on a finding that the applicant demonstrates the proposed use will meet the below requirements. It is staff's opinion that the evidence in the record, prepared in absence of testimony presented at a public hearing, supports the preliminary findings.

The use will not endanger the public health or safety.

Preliminary Applicant Findings:

1. The use will not be a danger to the public health or safety. The applicant will be installing a new fire hydrant. The business consists of sales and rental of low-speed electric vehicles so there will be no associated fuel storage.

The use will not injure the value of adjoining or abutting lands and will be in harmony with the area in which it is located.

Preliminary Applicant Findings:

1. The use will not injure the value of adjoining or abutting lands and is in harmony with the other buildings and uses adjacent to the parcel.

The use will be in conformity with the Land Use Plan or other officially adopted plans.

Preliminary Staff Findings:

- 1. The 2006 land Use Plan classifies this site as Limited Service within the Aydlett-Waterlilly-Churches Island Subarea.
- 2. The proposed use is in keeping with the policies of the plan, including Policies ED1 and ED4.

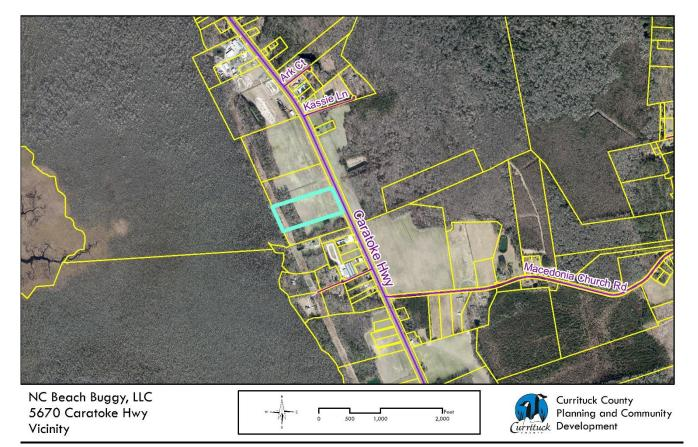
The use will not exceed the county's ability to provide adequate public facilities, including, but not limited to: schools, fire and rescue, law enforcement, and other county facilities. Applicable state standards and guidelines shall be followed for determining when public facilities are adequate.

Preliminary Staff Findings:

PB 21-07 NC Beach Buggy, LLC Use Permit Page 2 of 5

Attachment: NC BEACH BUGGIES STAFF REPORT (PB 22-10 Beach Buggy, LLC- Use Permit request for Auto Sales and Rental)

The use will have no effect on Currituck County Schools. The county has adequate public facilities t support this use. There will be no effect on the school system. Currituck County has adequate public facilities to serve this use.





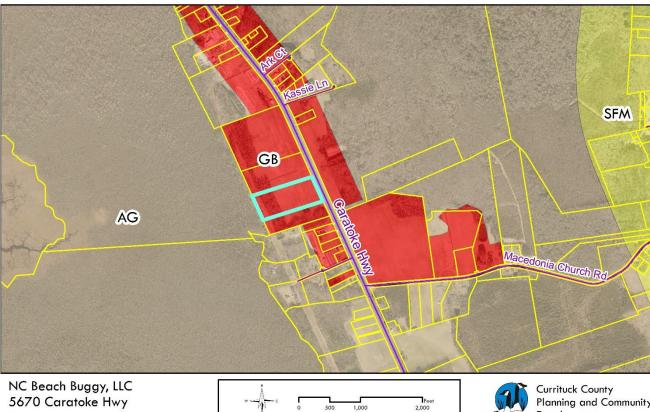
180

360

Feet 720

Currituck Development

5670 Caratoke Hwy Aerial



500

5670 Caratoke Hwy Zoning

Planning and Community Currituck Development

PB 21-07 NC Beach Buggy, LLC Use Permit Page 4 of 5

7.A.a



LUP Classes

180 360



# THE APPLICATION AND RELATED MATERIALS ARE AVAILABLE ON THE COUNTY'S WEBSITE Board of Commissioners: www.co.currituck.nc.us/board-of-commissioners-minutes-current.cfm

PB 21-07 NC Beach Buggy, LLC Use Permit Page 5 of 5



# Use Permit

Application

OFFICIAL USE ONL'	Y:
Case Number:	
Date Filed:	
Gate Keeper:	
Amount Paid:	

Contact Inform	ation			
APPLICANT:		PROPERTY OWNER:		
Name:	NC Beach Buggy, LLC	Name:	5752 Caratoke Highway, LLC	
Address:	200 N. Main St.	Address:	200 N. Main St.	
	Suffolk, VA 23434		Suffolk, VA 23434	
Telephone:	(252) 260-5700	Telephone:	(757) 416-4744	
E-Mail Addres	, brandon@ncbeachbuggies.com	•	justin@bushtaylor.com	
L-man Addres	J.			

LEGAL RELATIONSHIP OF APPLICANT TO PROPERTY OWNER: Landlord/Tenant

**Property Information** 

Physical Street Address: 5670 Caratoke Highway, Poplar Branch, NC 27965

Location: 5670 Caratoke Highway, Poplar Branch, NC 27965

Parcel Identification Number(s): 0084000030E0000

Total Parcel(s) Acreage: 10.01

Existing Land Use of Property: vacant land

Request

Project Name: NC Beach Buggy auto dealership

Proposed Use of the Property: Auto sales (low speed electric vehicles).

Deed Book/Page Number and/or Plat Cabinet/Slide Number: <u>BK 1563 PF #868-870 (3)</u>

Total square footage of land disturbance activity: 2,885 (all structures and parking lot)

Total lot coverage: <u>5668.28</u>

Existing gross floor area: 0

**Community Meeting** 

Date Meeting Held: April 20, 2022 @ 5:30pm

Meeting Location: \_\_\_\_\_\_\_ 5760 Caratoke Hwy Poplar Branch, NC 27965

Total vehicular use area:3500Proposed gross floor area:1400

Use Permit Application Page 5 of 8

Revi

7.A.b

L-11-1	
<del></del>	
Comr	applicant shall provide a response to the each one of the following issues. The Board nissioners must provide specific findings of fact based on the evidence submitted. All findings shall a in the affirmative for the Board of Commissioners to issue the use permit.
A.	The use will not endanger the public health or safety.
	The use will not endanger the public health or safety.
в.	The use will not injure the value of adjoining or abutting lands and will be in harmony with the area in which it is located.
	The use will not injure the value of any adjoining or abutting and is in harmony with the other buildings and uses adjacent to the par
c.	The use will be in conformity with the Land Use Plan or other officially adopted plan.
	Yes the use will be in conformity with the plans.
D,	The use will not exceed the county's ability to provide adequate public facilities, including, but limited to, schools, fire and rescue, law enforcement, and other county facilities. Applicable st standards and guidelines shall be followed for determining when public facilities are adequate.
	Yes. The use will not exceed any of these community services.
l, the	undersigned, do certify that all of the information presented in this application is accurate to the b
of my prope	knowledge, information, and belief. Further, I hereby authorize county officials to enter my erty for pyrposes of determining zoning compliance. All information submitted and required as participation process shall become public record.
7	NC BEACH BUGGY LLC Member 1
Prope	Multiplicant* JUSTIN BUSH Multiplicant* JUSTIN BUSH Multiplicant* Date
No. of Concession, Name of	Form must be signed by the owner(s) of record, contract purchaser(s), or other person(s) having a recognized

Use Permit Conceptual Plan Design Standards Checklist	
The table below depicts the design standards of the use permit application. Please make sure all applicable listed items to ensure all appropriate standards are reviewed.	to include
Use Permit	
Conceptual Plan Design Standards Checklist	
Date Received: TRC Date:	
Project Name: NC Beach Buggy auto dealership	
Applicant/Property Owner: NC Beach Buggy LLC / 5752 Caratoke Highw	av LLC
Applicant/Property Owner: 140 Dealer Daggy 2207 37 32 Oaratono Fight	<u>uy, 220</u>
Use Permit Conceptual Plan Design Standards Checklist	at size
1 Property owner name, address, phone number, and e-mail address.	
2 Site address and parcel identification number.	
3 North arrow and scale to be 1" = 100' or larger.	
4 Vicinity map showing property's general location in relation to streets, railroads, and	
waterways.	
5 Existing zoning classification and zoning setback lines of the property.	
6 A scaled drawing showing existing boundary lines, total acreage, adjacent use types, loc of streets, rights-of-way, and easements.	ation
<ul> <li>Approximate location of the following existing site features and infrastructure within the</li> </ul>	
property and within 50' of the existing property lines:	
Pedestrian circulation, vehicular use areas, structures, septic systems, wells, utility lines, v	/ater
lines, culverts, storm drainage pipes, ditches, canals, streams, wooded areas, ponds, and	d
cemeteries.	
8 Approximate location of the following proposed site features and infrastructure:	.
Structures and usages, parking and circulation plan (including streets, drives, loading ar	
service areas parking layout and pedestrian circulation features), fences and walls, ext	
lighting, drainage patterns and facilities intended to serve the development, landscape buffers and screening, and riparian buffers.	
<ul> <li>Approximate Flood Zone line and Base Flood Elevation as delineated on the "Flood Insura</li> </ul>	Ince
Rate Maps/Study Currituck County."	
10 Approximate location of all designated Areas of Environmental Concern or other such are	as
which are environmentally sensitive on the property, such as Maritime Forest, CAMA, 404,	
401 wetlands as defined by the appropriate agency.	
11 Sight distance triangles.	
12 Proposed common areas, open space set-asides, and required buffers.	
13 Architectural drawings and/or sketches illustrating the design and character of the propos	ed
Uses.	

Use Permit Application Page 7 of 8 Revised 7/1/2019

Use Permit Submittal Checklist

Staff will use the following checklist to determine the completeness of your application within ten business days of submittal. Please make sure all of the listed items are included. Staff shall not process an application for further review until it is determined to be complete.

# **Use Permit** Submittal Checklist

Date Received:

Project Name: NC Beach Buggy auto dealership

Applicant/Property Owner: NC Beach Buggy LLC / 5752 Caratoke Highway, LLC

Use	Use Permit Submittal Checklist		
1	Complete Use Permit application		
2	Application fee (\$300)		
3	Community meeting written summary		
4	Conceptual plan, if applicable		
5	Architectural elevations, if applicable		
6	2 copies of plans		
7	2 hard copies of ALL documents		
8	1 PDF digital copy of all plans AND documents (ex. Compact Disk – e-mail not acceptable)		

For Staff Only

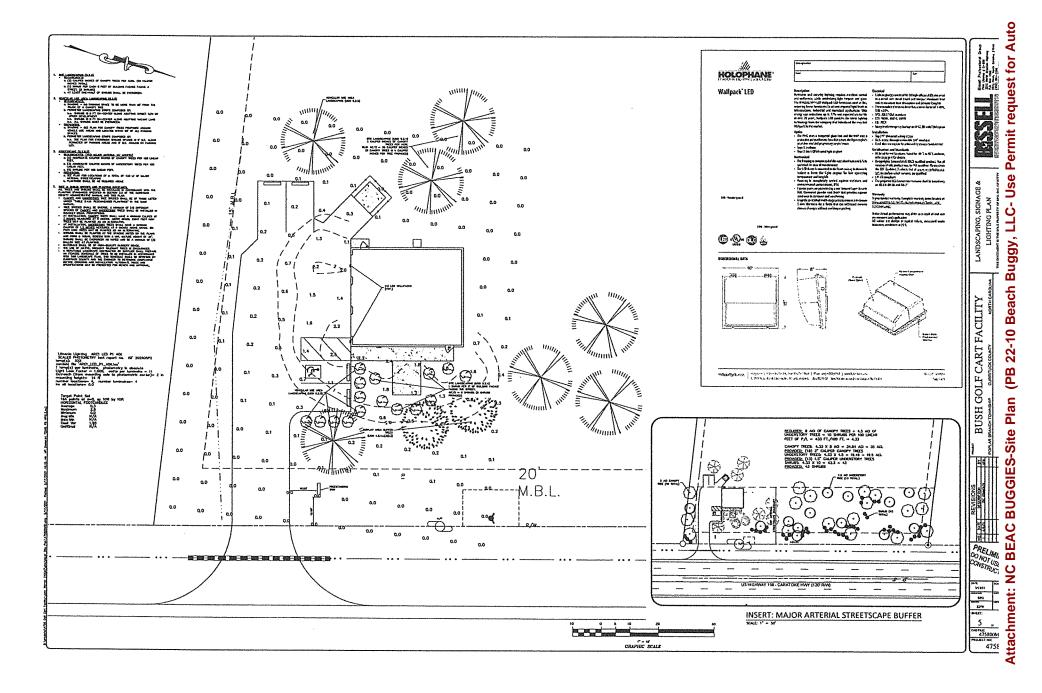
#### **Pre-application Conference**

Pre-application Conference was held on \_\_\_\_\_ and the following people were present:

#### Comments

Use Permit Application Page 8 of 8 Revised 7/1/2019





Packet Pg. 16

# NC Beach Buggy LLC Community Meeting Notes

Meeting was held at: 5760 Caratoke Hwy, Poplar Branch, NC 27965 April 20, 2022

Meeting Began at 5:30pm.

Brandon Reed with NC Beach Buggy LLC, Jason Litteral and Savannah Newbern with Currituck County were the only attendees.

No Questions or concerns were raised.


The meeting ended at 5:45 pm.

April 20 2022 5:30 PM

Attendance

Name Brandon Reed JASON LITTERAL Savannah Newbern 252-232-6066

phone 757-286-5363 252-232-6052



7.A.d

# Agenda ID Number – 3527

Agenda Item Title: PB 21-21 Algonquin Subdivision:

Submitted By: Cheri Elliott - Planning & Community Development

Item Type: Quasi-Judicial

Presenter of Item: Kevin Kemp

Board Action: Action

# Brief Description of Agenda Item:

Request for a preliminary plat/special use permit for a 10-lot traditional subdivision located on Indian Kettle Road, Jarvisburg, Tax Map 109, Parcel 53F, Poplar Branch Township.

# Planning Board Recommendation:

Staff Recommendation:	Application Reviewed		
TRC Recommendation:	Application Reviewed		



# STAFF REPORT PB 21-21 ALGONQUIN SUBDIVISION PRELIMINARY PLAT/SPECIAL USE PERMIT BOARD OF COMMISSIONERS AUGUST 15, 2022

APPLICATION SUMMARY	
Property Owner: Joel K. & Stacy A. Justice PO Box 208 Grandy, NC 27939	Applicant: Same
Case Number: PB 21-21	Application Type: Preliminary Plat/Special Use Permit
Parcel Identification Number: 0109-000-053F-0000	Existing Use: Vacant
Land Use Plan Classification: 2006 LUP Limited Service	Parcel Size (Acres): 15.48 acres
<b>Zoning:</b> Single Family Residential Mainland (SFM)	
Number of Units: 10 residential lots	Project Density: .64 dwelling unit/acre
Required Open Space: 4.33 acres (30%)	Provided Open Space: 4.48 acres (30.83%)

SURROUNDING PARCELS				
	Land Use	Zoning		
North	Low density residential AG			
South	Mining operation/Agricultural/ Low density residential	AG		
East	Institutional (Jarvisburg Elementary School)	AG		
West	Agricultural/Low density residential	AG		

# STAFF ANALYSIS

The applicants are requesting preliminary plat approval of a Type I, 10-lot Traditional Subdivision on a 15.48-acre tract zoned SFM. The minimum lot size for a Traditional Subdivision in SFM is 40,000 square feet and the proposed lots range from 40,000 to 43,064 square feet.

The subject parcel is the residual tract of Algonquin Subdivision, a four-lot private access subdivision that was recorded on July 22, 2002. The applicants propose to improve the existing gravel road, Indian Kettle Road (a 45' wide private right-of-way) to a 20' wide paved road in accordance with NCDOT construction standards. A sidewalk will be installed on one side of the road in the existing right-of-way to achieve compliance with the UDO. The applicants propose a 45' wide right-of-way extension of Indian Kettle Road and a cul-de-sac for access to the proposed lots and open space area. The new portion of the right-of-way will include a 20' wide paved street and 5' wide sidewalks on each side. Roadside swales are proposed. A 15' utility and drainage easement is proposed along Indian Kettle Road and street trees are proposed in a 10' planting easement.

7.B.a

PB 21-21 Algonquin Preliminary Plat/Special Use Permit Page **1** of **6**  Cluster mailbox units are proposed within the cul-de-sac in accordance with NCDOT standards. The requisite open space area is proposed at the rear of the subdivision and existing vegetation is required to be maintained.

INFRASTRUCTURE				
Water	Public			
Sewer	On-site septi			
Transportation	Pedestrian:	Pedestrian: Sidewalks on both sides of proposed street extension, sidewalk proposed on one side of existing street		
Stormwater/Drainage	Property line	Property line vegetative swales will convey runoff to roadside swales and flow to the proposed open space pond that will discharge to		
Lighting		nting proposed		
Landscaping	Street trees	along internal str areas to remain		
Recreation and Park Area Dedication	A payment ir	n lieu of the dedic	cation shall be provided.	
Riparian Buffers	Not required			
	nools in the County hav		Schools' attendance area. There by to serve the additional student	
	ADEQUATE PUBLIC I	ACILITIES – SC	CHOOLS <sup>1</sup>	
School	2021-2022 Actual Capacity <sup>2</sup>	Committed Capacity <sup>3</sup>	Proposed Capacity Changes Number of Students	
Moyock Elementary Shawboro Elementary Central Elementary	132% 101% 99%	135%	0	
Griggs Elementary Jarvisburg Elementary	61% 92%	100%	1 student	
Knotts Island Elementary	44%	44%	0	
Moyock Middle Currituck Middle	95% 63%	93%	0 students	
Currituck High	83%	100%	1 student	

### COMMUNITY MEETING

### SCHOOLS

ADEQUATE PUBLIC FACILITIES – SCHOOLS <sup>1</sup>					
School	2021-2022 Actual Capacity <sup>2</sup>	Committed Capacity <sup>3</sup>	Proposed Capacity Changes Number of Students		
Moyock Elementary Shawboro Elementary	132% 101%	135%	0		
Central Elementary	99%				
Griggs Elementary Jarvisburg Elementary	61% 92%	100%	1 student		
Knotts Island Elementary	44%	44%	0		
Moyock Middle Currituck Middle	95% 63%	93%	0 students		
Currituck High JP Knapp Early College	83% 80%	100%	1 student		

<sup>1</sup>Does not include minor subdivisions, exempt subdivisions, and subdivisions approved prior to the adoption of the adequate public facilities ordinance (October 1994)

<sup>2</sup>Capacity percentages are based on 2021-2022 school year classroom standards and Apr 1, 2022 enrollment

<sup>3</sup>Capacity percentages are based on the 2021-2022 school year classroom standards and Apr 1, 2022 enrollment

Attachment: 1 - BOC Staff Report Algonquin PP SUP (PB 21-21 Algonquin Subdivision)

# STAFF REVIEW

# **TECHNICAL REVIEW COMMITTEE**

The Technical Review Committee (TRC) reviewed the application and provided the following comments:

- 1. A fee in lieu of recreation and park area dedication is required to be paid prior to recording the final plat.
- 2. Proposed recombination of existing Justice lot (shown on sheet 3 of 6) shall occur prior to submittal of construction drawings.

# 2006 Land Use Plan

The proposed development is in the Limited-service land class by the 2006 Currituck County Land Use Plan. The purpose of the Limited Services Area class is to provide for primarily residential development at low densities. While low-density development may continue to locate in these areas, it is recognized that soil limitations, flood prone areas, and a lack of infrastructure and services may prevent these areas from ever reaching an urban level of development. Residences in these areas usually employ wells and private septic tanks. Because many of the areas identified for Limited Service also include prime farmland efforts should be made to ensure that thriving agricultural operations are protected from encroaching development through the use of buffering, landscaping, and conservation-oriented design.

Despite the overall low density of these areas, efforts should be made to encourage clusters of residential uses to preserve open space and to provide for a sense of a "community". Base development density should be 1 unit per acre but could be increased to 1.5 units per acre through overlay zoning depending upon whether service facilities are in place or planned and the potential impact on the surrounding community.

The proposed development is .64 units per acre with on-site septic systems and open space set-asides and is generally in conformance with the 2006 Land Use Plan.

# SPECIAL USE PERMIT REVIEW STANDARDS

Following an evidentiary hearing, the board shall decide if the application is in accordance with Section 2.3.10, Decision-Making Body Review and Decision, and Section 2.4.6.D, Special Use Permit Review Standards. It is the burden of the applicant to provide evidence to address the Review Standards. The applicant's findings can be found in the attached application.

# Special Use Permit Review Standards

A special use permit shall be approved on a finding that the applicant demonstrates the proposed use will:

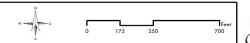
- 1. Not endanger the public health or safety.
- 2. Not injure the value of adjoining or abutting lands and will be in harmony with the area in which it is located.
- 3. Be in conformity with the Land Use Plan or other officially adopted plan.
- 4. Not exceed the county's ability to provide adequate public facilities, including but not limited to schools, fire and rescue, law enforcement, and other county facilities. Applicable state standards and guidelines shall be followed for determining when public facilities are adequate.



PB 21-21 Algonquin Preliminary Plat/Special Use Permit Context



PB 21-21 Algonquin Preliminary Plat/Special Use Permit 2020 Aerial Photography





Currituck County

Currituck Department

Development Services

1

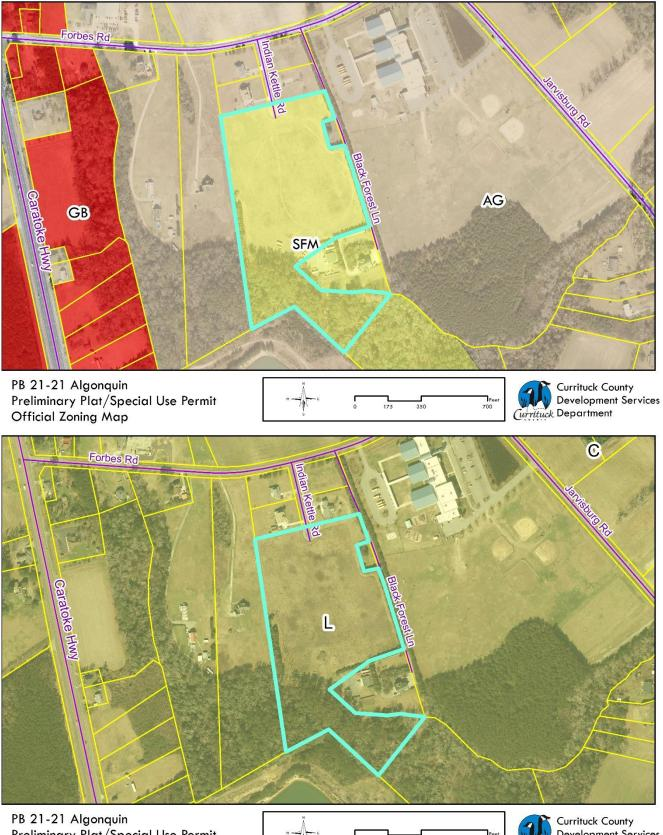
Fee 1,460

730

36.5

PB 21-21 Algonquin Preliminary Plat/Special Use Permit Page **4** of **6** 

7.B.a



Preliminary Plat/Special Use Permit 2006 Land Use Plan

700 175 350

Currituck County Development Services Currituck Department

PB 21-21 Algonquin Preliminary Plat/Special Use Permit Page **5** of **6** 

THE APPLICATION AND RELATED MATERIALS ARE AVAILABLE ON THE COUNTY'S WEBSITE Board of Commissioners: <u>www.co.currituck.nc.us/board-of-commissioners-minutes-current.cfm</u>

> PB 21-21 Algonquin Preliminary Plat/Special Use Permit Page **6** of **6**

Packet Pg. 25

Test	Major Subdivision Application		Doto Filedi Gate Kaeper Angunt Putch
Contact Informat	ion		
APPLICANT	Joel K. & Stacy A. Justice	PROPERTY OW) Joel K. Ji Name	ustice, Stacy A. Justice
Name	PO Box 208	Address:	Same
Address	Grandy, NC 27939 252-493-2500	Telephone	Same
Telephonei	joel@bluewaterrestoration.com		Same
E-Mail Address:	and the second sec	Same	
LEGAL RELATIO	NSHIP OF APPLICANT TO PROPERTY O	WNER	
Request			
Subdivision Nation Number of Lots TYPE OF S Conser Amend C Prelimi VoTy C Constr Final F	or Units: 10	y for purposes of	DF SUBDIVISION Traditional Development Conservation Subdivision Planned Unit Development Planned Development
"NOTE: Form recognized pro	must be signed by the owner(s) of record, operty interest. If there are multiple proper lecting, if applicable		

.

# Attachment to Application (Use Permit Criteria)

# Purpose:

The Algonquin subdivision proposes the division of approximately 15.5 acres of land that is zoned SFM into a traditional subdivision of only ten 40,000 sq. ft. single-family lots, leaving the wooded portion as a residual open space area. Open space set-asides exceed the UDO requirements; stormwater management and erosion control will be provided in accordance with the current Currituck stormwater manual and the UDO by directing runoff to an appropriately sized stormwater retention pond. The existing roadway will be improved to NCDOT construction standards.

# Suggested Findings:

- A. The use will adhere to County health and safety standards, including recommendations made by Albemarle Regional Health Services, the NC
   Department of Transportation and the NC Public Water Supply Section. The project should not adversely affect the public health or safety.
- B. Land to the north and west is single family homes; the land to the south is woodland and a sand mine; land to the east is the Jarvisburg elementary school. A wooded open space buffer is being provided to the sand mine. This tract will be developed with lot sizes similar to the existing adjacent minor subdivision. The use will not injure the value of adjoining or abutting lands, and will be in harmony with the surrounding area.
- C. The Land Use Plan classifies this area as Limited Service, intended " to provide for primarily residential development at low densities". "Base development density should be 1 unit per acre but could be increased to 1.5 units per acre..." The proposed development density is 0.67 unit per acre, well under the density envisioned in the Land Use Plan and consistent with the UDO density proposed for traditional subdivisions in the SFM zoning district.

The following Land Use Plan policies are relevant to and support this request:

POLICY HN1: Currituck County shall encourage development to occur at densities appropriate for the location.

• The density is below the allowable density in this zoning district and Land Use Plan classification.

POLICY TR12: New residential developments shall provide for the installation of PAVED PUBLIC ROADWAY AND DRAINAGE INFRASTRUCTURE at the time of development.

• An existing gravel road will be upgraded to meet NCDOT standards for paved roads.

POLICY WS6: Currituck County endorses the proper use and maintenance of APPROVED SEPTIC SYSTEMS in suitable soils as an environmentally acceptable means of treating and dispersing waste from low-density development.

• ARHS has approved each lot for development using conventional septic systems.

POLICY PR6: All new residential development shall provide for ADEQUATE OPEN SPACE AND RECREATION IMPROVEMENTS including, as may be appropriate, funding in proportion to the demand created by the development. The amount of open space and improvements may be determined according to the number of dwelling units in the development and/or by a percentage of the total acreage in the development. Fees in lieu of land dedication shall be based on the inflation adjusted assessed value of the development or subdivision for property tax purposes.

• Over 30% open space is being provided. Because of the small required recreation & parkland dedication, a fee in lieu of dedication is being offered.

POLICY WQ3: Currituck County supports policies, plans and actions that help protect the water quality of the county's estuarine system by preventing SOIL EROSION AND SEDIMENTATION, and by controlling the quantity and quality of STORMWATER RUNOFF entering the estuary; and POLICY WQ4: RUNOFF AND DRAINAGE from development, forestry and agricultural activities shall be of a quality and quantity as near to natural conditions as possible. Post-development runoff shall not exceed pre-development volumes.

- Stormwater management and erosion control will be provided in accordance with the current Currituck stormwater manual and the UDO by directing runoff to an appropriately sized stormwater retention pond.
- The existing Forbes ditch will be cleaned out through the property and an easement will be provided for ongoing maintenance.
  - D. Currituck County has adequate public facilities to serve the proposed subdivision.

Use Permit Review Standards, if applicable PUD Amended Sketch Plan/Use Permit, Type II Preliminary Plat Purpose of Use Permit and Project Narrative (please provide on additional paper if needed): See attached The applicant shall provide a response to the each one of the following issues. The Board of Commissioners must provide specific findings of fact based on the evidence submitted. All findings shall be made in the affirmative for the Board of Commissioners to issue the use permit. The use will not endanger the public health or safety. See attached The use will not injure the value of adjoining or abutting lands and will be in harmony with the area in which it is located. See attached The use will be in conformity with the Land Use Plan or other officially adopted plan. See Attached The use will not exceed the county's ability to provide adequate public facilities, including, but not limited to, schools, fire and rescue, law enforcement, and other county facilities. Applicable state standards and guidelines shall be followed for determining when public facilities are adequate. See attached

I, the undersigned, do certify that all of the information presented in this application is accurate to the best of my knowledge, information, and belief. Further, I hereby authorize county officials to enter my property for purposes of determining zoning compliance. All information submitted and required as part of this application process shall become public record.

Property Owner(s)/Applicant\*/

Α.

Β.

C,

D.

Date

\*NOTE: Form must be signed by the owner(s) of record, contract purchaser(s), or other person(s) having a recognized property interest. If there are multiple property owners/applicants a signature is required for each.

Major Subdivision Application Updated 9/2021 Page 6 of 12

Attachment: Updated Use Permit review standards (PB 21-21 Algonquin Subdivision)

# Attachment to Application (Use Permit Criteria)

# Purpose:

The Algonquin subdivision proposes the division of approximately 15.48 acres of land that is zoned SFM into a traditional subdivision of only ten 40,000 sq. ft. single-family lots, leaving the wooded portion as a residual open space area. Open space set-asides exceed the UDO requirements; stormwater management and erosion control will be provided in accordance with the current Currituck stormwater manual and the UDO by directing runoff to an appropriately sized stormwater retention pond. The existing roadway will be improved to NCDOT construction standards.

# **Suggested Findings:**

- A. The use will adhere to County health and safety standards, including recommendations made by Albemarle Regional Health Services, the NC Department of Transportation and the NC Public Water Supply Section. The project should not adversely affect the public health or safety.
- B. Land to the north and west is single family homes; the land to the south is woodland and a sand mine; land to the east is the Jarvisburg elementary school. A wooded open space buffer is being provided to the sand mine. This tract will be developed with lot sizes similar to the existing adjacent minor subdivision. The use will not injure the value of adjoining or abutting lands, and will be in harmony with the surrounding area.
- C. The Land Use Plan classifies this area as Limited Service, intended " to provide for primarily residential development at low densities". "Base development density should be 1 unit per acre but could be increased to 1.5 units per acre..." The proposed development density is 0.67 unit per acre, well under the density envisioned in the Land Use Plan and consistent with the UDO density proposed for traditional subdivisions in the SFM zoning district.

The following Land Use Plan policies are relevant to and support this request:

POLICY HN1: Currituck County shall encourage development to occur at densities appropriate for the location.

• The density is below the allowable density in this zoning district and Land Use Plan classification.

POLICY TR12: New residential developments shall provide for the installation of PAVED PUBLIC ROADWAY AND DRAINAGE INFRASTRUCTURE at the time of development.

• An existing gravel road will be upgraded to meet NCDOT standards for paved roads.

POLICY WS6: Currituck County endorses the proper use and maintenance of APPROVED SEPTIC SYSTEMS in suitable soils as an environmentally acceptable means of treating and dispersing waste from low-density development.

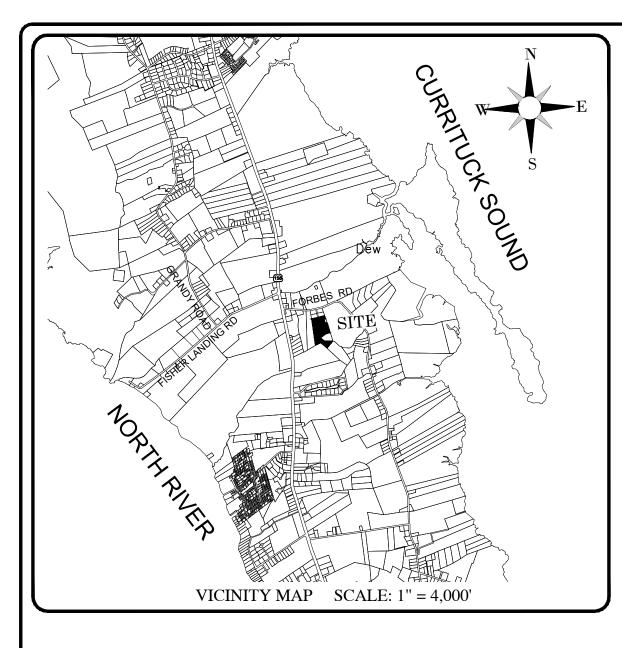
• ARHS has approved each lot for development using conventional septic systems.

POLICY PR6: All new residential development shall provide for ADEQUATE OPEN SPACE AND RECREATION IMPROVEMENTS including, as may be appropriate, funding in proportion to the demand created by the development. The amount of open space and improvements may be determined according to the number of dwelling units in the development and/or by a percentage of the total acreage in the development. Fees in lieu of land dedication shall be based on the inflation adjusted assessed value of the development or subdivision for property tax purposes.

• Over 30% open space is being provided. Because of the small required recreation & parkland dedication, a fee in lieu of dedication is being offered.

POLICY WQ3: Currituck County supports policies, plans and actions that help protect the water quality of the county's estuarine system by preventing SOIL EROSION AND SEDIMENTATION, and by controlling the quantity and quality of STORMWATER RUNOFF entering the estuary; and POLICY WQ4: RUNOFF AND DRAINAGE from development, forestry and agricultural activities shall be of a quality and quantity as near to natural conditions as possible. Post-development runoff shall not exceed pre-development volumes.

- Stormwater management and erosion control will be provided in accordance with the current Currituck stormwater manual and the UDO by directing runoff to an appropriately sized stormwater retention pond.
- The existing Forbes ditch will be cleaned out through the property in consultation with the Currituck County stormwater manager and an easement will be provided to Currituck County for ongoing maintenance.
  - D. Currituck County has adequate public facilities to serve the proposed subdivision.



# ALGONQUIN SUBDIV

# A 10 PARCEL SUBDIVISION POPLAR BRANCH TOWNSHIP CURRITUCK COUNTY

# **GENERAL NOTES:**

PROJECT NAME: ALGONQUIN SUBDIVISION APPLICANT: JOEL K. & STACY A. JUSTICE PO BOX 208 GRANDY, NC 27939

- OWNERS: JOEL K. & STACY A. JUSTICE PROPERTY DATA:
- PARCEL ID#: 0109-000-053F-0000 PRIMARY ADDRESS: INDIAN KETTLE RD JARVISBURG, NC RECORDED REFERENCES: D.B. 02, PG. SP/55/57 PC: K, SL. 30
- 3. PROPERTY ZONING: SFM
- 4. F.I.R.M. DATA: ZONE X. F.E.M.A. F.I.R.M. MAP PANEL 3720092000K, CID 370078, EFFECTIVE DATE DECEMBER 21, 2018.
- THIS PROPERTY CONTAINS NO ACOE "404' JURISDICTIONAL WETLANDS.
- 6. A 10' EASEMENT FOR UTILITIES AND DRAINAGE ALONG REAR AND SIDE PROPERTY LINES AND A 15' EASEMENT ALONG FRONT PROPERTY LINES IS HEREBY ESTABLISHED.
- 7. A NON-EXCLUSIVE DRAINAGE EASEMENT IS HEREBY DEDICATED ACROSS ALL OPEN SPACE AREAS FOR THE PURPOSES OF OPERATION AND MAINTENANCE OF STORMWATER MANAGEMENT SYSTEM.
- 8. EXISTING CONDITION INFORMATION BASED ON A COMBINATION OF THE FOLLOWING: • 2021 FIELD SURVEY DATA OBTAINED BY BISSELL PROFESSIONAL GROUP • FIELD TOPOGRAPHIC SURVEY DATA BY BISSELL PROFESSIONAL GROUP • ELEVATIONS ARE REFERENCED TO NAVD 1988 VERTICAL DATUM.
- SUBDIVISION IS DESIGNED FOR SINGLE FAMILY DWELLINGS OF LESS THAN 4,800 S.F. AND NO GREATER THAN 2 STORIES.
- 10. EXISTING VEGETATION IN OPEN SPACE AREAS SHALL BE MAINTAINED.
- 11. AVAILABLE WATER SUPPLY IS 919 GPM PER COUNTY GIS.
- 12. A NON-EXCLUSIVE DRAINAGE EASEMENT IS DEDICATED TO CURRITUCK COUNTY ACROSS ALL OPEN SPACE AREAS. A 25' DRAINAGE EASEMENT IS HEREBY ESTABLISHED FROM THE TOP OF BANK OF ALL DITCHES DRAINING 5 OR MORE ACRES.
- 13. A 10 FT. EASEMENT IS HEREBY ESTABLISHED ALONG ALL LOTS ABUTTING A STREET RIGHT-OF-WAY FOR THE PLANTING AND MAINTENANCE OF STREET TREES. (SEE SECTION ON SHEET 6).
- 14. ALL NEW UTILITIES SHALL BE INSTALLED UNDERGROUND.
- 15. MINIMUM FRONT SETBACK IS HEREBY INCREASED TO 25 FT.
- 16. A PAYMENT IN LIEU OF RECREATION & PARK AREA DEDICATION WILL BE PROVIDED IN ACCORDANCE WITH CURRITUCK COUNTY UNIFIED DEVELOPMENT ORDINANCE. PAYMENT IN LIEU OF RECEIVED BY THE COUNTY SHALL BE USED ONLY FOR THE ACQUISITION AND DEVELOPMENT OF RECREATION PARK AREAS, AND OPOEN SPACE SITES CONSISTENT WITH THE REQUIREMENTS OF THE NORTH CAROLINA GENERAL STATUTES SECTION153A-331.
- 17. (UDO SECTION 5.3.3.B) IN EASEMENTS AROUND FIRE PROTECTION FACILITIES FENCES LOCATED WITHIN UTILITY EASEMENTS OR FIRE PROTECTION FACILITIES SHALL RECEIVE WRITTEN AUTHORIZATION FROM THE EASEMENT HOLDER OR THE COUNTY, (AS APPROPRIATE). THE COUNTY SHALL NOT BE RESPONSIBLE FOR DAMAGE TO, OR THE REPAIR OR REPLACEMENT OF, FENCES THAT MUST BE REMOVED TO ACCESS SUCH EASEMENTS OR FACILITIES.

SURVEYOR'S CERTIFICATION I, MICHAEL D. BARR, CERTIFY THAT THIS PLAT WAS DRAWN UNDER MY SUPERVISION FROM AN ACTUAL SURVEY MADE UNDER MY SUPERVISION (DEED AND DESCRIPTION RECORDED IN BOOKS REFERENCED); THAT THE BOUNDARIES NOT SURVEYED ARE CLEARLY INDICATED AS DRAWN FROM INFORMATION FOUND IN BOOKS REFERENCED; THAT THE RATIO OF PRECISION AS CALCULATED IS 1:10,000; THAT THIS PLAT WAS PREPARED IN ACCORDANCE WITH G.S. 47-30 AS AMENDED.

THIS IS TO CERTIFY THAT THIS SURVEY CREATES A SUBDIVISION OF LAND WITHIN THE AREA OF A COUNTY OR MUNICIPALITY THAT HAS AN ORDINANCE THAT REGULATES PARCELS OF LAND.

WITNESS MY ORIGINAL SIGNATURE, REGISTRATION NUMBER AND SEAL THIS \_\_\_\_\_

DAY OF \_\_\_\_\_, A.D., 2018.

SIGNATURE

\_\_\_\_\_L-1756

DEVELOPMENT NOTES:

TOTAL TRACT AREA: AREA TO BE RECOMBINED INTO PARCEL A NET AREA FOR DEVELOPMENT: PROPOSED LOT AREA: PROPOSED R/W AREA: REQUIRED OPEN SPACE (30%): OPEN SPACE PROVIDED: # OF PROPOSED LOTS: AVERAGE LOT AREA: PROPOSED RIGHT-OF-WAY WIDTH: PROPOSED PAVED ROADWAY WIDTH: 20 FT. E.O.P.-E.O.P. LINEAR FEET OF ON-SITE ROADWAY: OT DEVELOPMENT CONFIGURATION: LOT AREAS: VARY FROM 40,000 S.F. TO 43,064 S.F.

125 FT. (EXCEPT MINIMUM LOT WIDTH: CUL-DE-SAC LOTS)

OWNERSHIP AND DEDICATION CERTIFICATE I HEREBY CERTIFY THAT I AM THE OWNER OF WHICH PROPERTY IS LOCATED WITHIN THE SU CURRITUCK COUNTY, THAT I HEREBY FREELY DEDICATE TO PUBLIC USE ALL AREA SHOWN ALLEYS, WALKS, RECREATION AND PARKS, OF THOSE SPECIFICALLY INDICATED AS PRIVATE AREAS UNTIL THE OFFER OF DEDICATION IS A AUTHORITY OR HOME OWNERS' ASSOCIATION. AS DEDICATED FOR A PUBLIC USE SHALL BE OTHER PUBLIC USE AUTHORIZED BY LAW WHE APPROPRIATE PUBLIC AUTHORITY IN THE PUBLIC
DATE
DATE
I,, A
OFCOUNTY, NORTH CAR
APPEARED BEFORE ME THIS DATE AND ACKN FOREGOING CERTIFICATE.
WITNESS MY HAND AND OFFICIAL SEAL THIS 20
NOTAR
MY COMMISSION EXPIRES

Sheet Number	Sheet Title
1	COVER SHEET, DEVELOPMENT NOTES & SITE LO
2	EXISTING SITE FEATURES & CONDITIONS PL
3	PROPOSED SUBDIVISION & SITE AMENITIES P
4	PRELIMNARY DRAINAGE & UTILITIES PLAN
5	PROPOSED LANDSCAPING & BUFFERING PL/
6	TYPICAL CONSTRUCTION DETAILS

15.48 AC. 0.95 AC. 14.53 AC. 9.31 AC. 0.74 AC. 4.33 AC. 4.48 AC. (30.83%) 10 LOTS 40,422.50± S.F. 45 FT. 494 L.F.±

> F THE PROPERTY DESCRIBED HEREON, UBDIVISION REGULATION JURISDICTION OF ADOPT THIS PLAT OF SUBDIVISION AND ON THIS PLAT AS STREETS, UTILITIES, PEN SPACE AND EASEMENTS, EXCEPT AND THAT I WILL MAINTAIN ALL SUCH ACCEPTED BY THE APPROPRIATE PUBLIC ALL PROPERTY SHOWN ON THIS PLAT DEEMED TO BE DEDICATED FOR ANY HEN SUCH USE IS APPROVED BY THE IBLIC INTEREST.

OWNER NOTARY PUBLIC ROLINA, DO HEREBY CERTIFY THAT PERSONALLY

NOWLEDGED THE DUE EXECUTION OF THE \_\_\_\_\_ DAY OF\_\_\_\_\_

RY PUBLIC

REQUIRED IMPROVEMENTS CERTIFICATE I HEREBY CERTIFY THAT ALL IMPROVEMENTS REQUIRED BY THE CURRITUCK COUNTY UNIFIED DEVELOPMENT ORDINANCE HAVE BEEN INSTALLED IN ACCORDANCE WITH THE PLANS AND SPECIFICATIONS PREPARED BY BISSELL PROFESSIONAL GROUP, AND SAID IMPROVEMENTS COMPLY WITH CURRITUCK COUNTY SPECIFICATIONS.

DATE

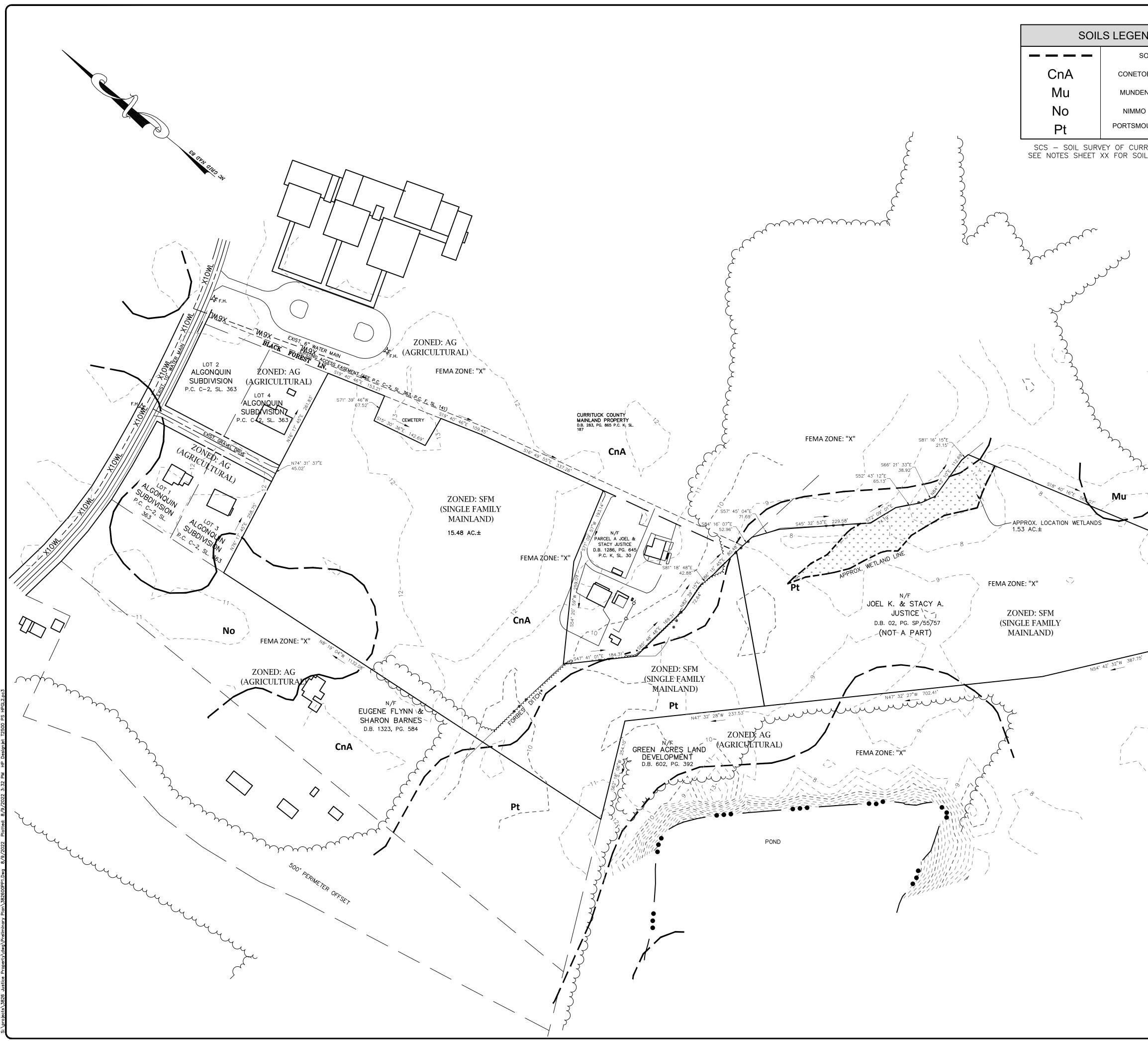
REGISTRATION NUMBER

REGISTERED LAND SURVEYOR/ENGINEER

STORMWATER STATEMENT NO MORE THAN <u>30%</u> OF ANY LOT SHAL STRUCTURES AND MATERIALS, INCLUDIN BRICK STONE, SLATE, OR SIMILAR MATE DECKING OR THE WATER SURFACE OF IS INTENDED TO ENSURE COMPLIANCE NUMBER \_\_\_\_\_ ISSUED B THE COVENANT MAY NOT BE CHANGED CONSENT OF THE STATE. FILLING IN C CONVEYANCES (DITCHES, SWALES, ETC. DEVELOPMENT, EXCEPT FOR AVERAGE PROHIBITED BY ANY PERSON. THE LO IN THE CURRITUCK COUNTY UNIFIED DE DIFFERENT THAN THE NC STATE STORM RESTRICTIVE LOT COVERAGE SHALL APP

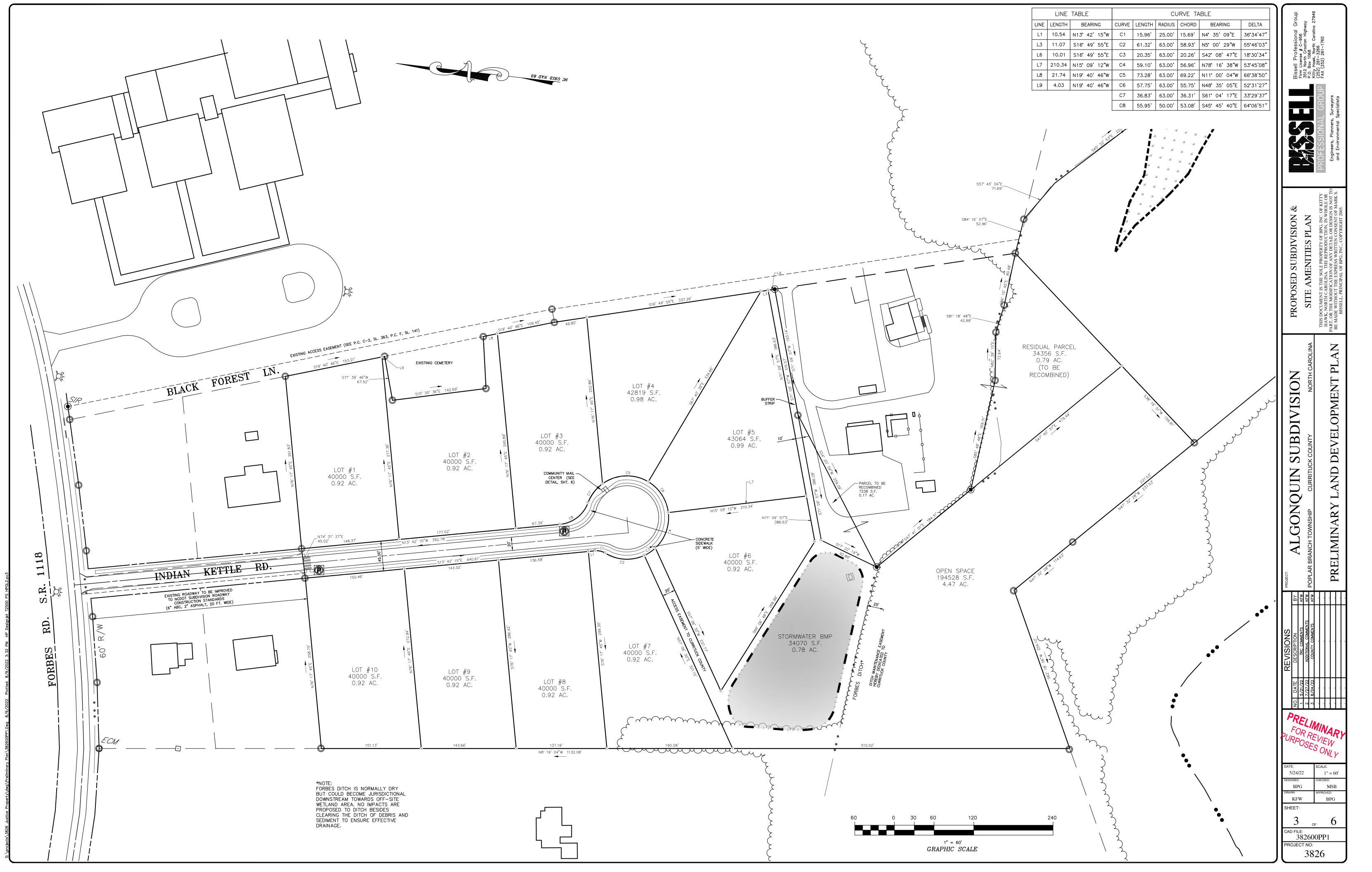
VISION NORTH CAROLINA		Final StateBissell Professional Group Firm License # C-956 3512 North Croatan Highway P.O. Box 1068 
OCATION	AROLINA	COVER SHEET, DEVELOPMENT NOTES & SITE LOCATION THIS DOCUMENT IS THE SOLE PROPERTY OF BPG, INC. OF KITTY HAWK, NORTH CAROLINA. THE REPRODUCTION, IN WHOLE OR PART, OR THE MODIFICATION OF ANY DETAIL OR DESIGN IS NOT TO BE MADE WITHOUT THE EXPRESS WRITTEN CONSENT OF MARK S. BISSELL, PRINCIPAL OF BPG, INC., COPYRIGHT 2005.
LAN PLAN N LAN	LEGEND         ROADWAY CENTERLINE         RIGHT-OF-WAY         PROPERTY BOUNDARY         ADJOINING PROPERTY LINE         EXISTING DITCH CENTERLINE         PROPOSED SWALE W/ FLOW ARROW         PROPOSED SWALE W/ FLOW ARROW         PROPOSED SWALE HIGH POINT         EXISTING CULVERT         PROPOSED CONTOUR         EXISTING CULVERT         PROPOSED DRAINAGE STRUCTURE         NO PARKING SIGN         CROSSWALK         UTILITY LEGEND         WL       EXISTING WATER LINE         PROPOSED FIRE HYDRANT ASSEMBLY         PROPOSED FIRE HYDRANT ASSEMBLY         PROPOSED BLOW-OFF ASSEMBLY	REVISIONSPROFET:DESCRIPTIONBY DESCRIPTIONDESCRIPTIONBY DESCRIPTIONDESCRIPTIONKEW MENTSADDITIONAL COMMENTSKEW KEW POPLAR BRANCH TOWNSHIPADDITIONAL COMMENTSKEW COUNTY COMMENTSADDITIONAL COMMENTSKEW KEW COUNTY COUNTYADDITIONAL COMMENTSCURRITUCK COUNTYADDITIONAL COMMENTSNORTH CAROLINAADDITIONAL COMMENTSNORTH COUNTYADDITIONAL COMMENTSNORTH CAROLINAADDITIONAL COMMENTSNORTH CAROLINAADDITIONAL COMMENTSNORTH CAROLINA
LL BE COVERED BY IMPERVIOUS NG ASPHALT, GRAVEL, CONCRETE, ERIAL, NOT INCLUDING WOOD SWIMMING POOLS. THIS COVENANT WITH THE STORMWATER PERMIT BY THE STATE OF NORTH CAROLINA. OR DELETED WITHOUT THE DR PIPING OF ANY VEGETATIVE ) ASSOCIATED WITH THIS DRIVEWAY CROSSINGS, IS STRICTLY T COVERAGE ALLOWANCE PROVIDED EVELOPMENT ORDINANCE MAY BE MWATER PERMIT. THE MOST PLY.	PUBLIC STREETS DIVISION OF HIGHWAY DISTRICT ENGINEER CERTIFICATE         I HEREBY CERTIFY THAT THE PUBLIC STREETS SHOWN ON THIS PLAT         ARE INTENDED FOR DEDICATION AND HAVE BEEN DESIGNED OR         COMPLETED IN ACCORDANCE WITH AT LEAST THE MINIMUM         SPECIFICATIONS AND STANDARDS OF THE NC DEPARTMENT OF         TRANSPORTATION FOR ACCEPTANCE OF SUBDIVISION STREETS ON THE         NC HIGHWAY SYSTEM FOR MAINTENANCE.         DATE         DATE         DISTRICT ENGINEER         REVIEW OFFICER CERTIFICATE         STATE OF NORTH CAROLINA         COUNTY OF CURRITUCK         N         PLAT TO WHICH THIS CERTIFICATION IS AFFIXED MEETS ALL         DATE         DISTRICT ENGINEER         I         DATE         DATE	Image: second system         Image: second system

7.B.e

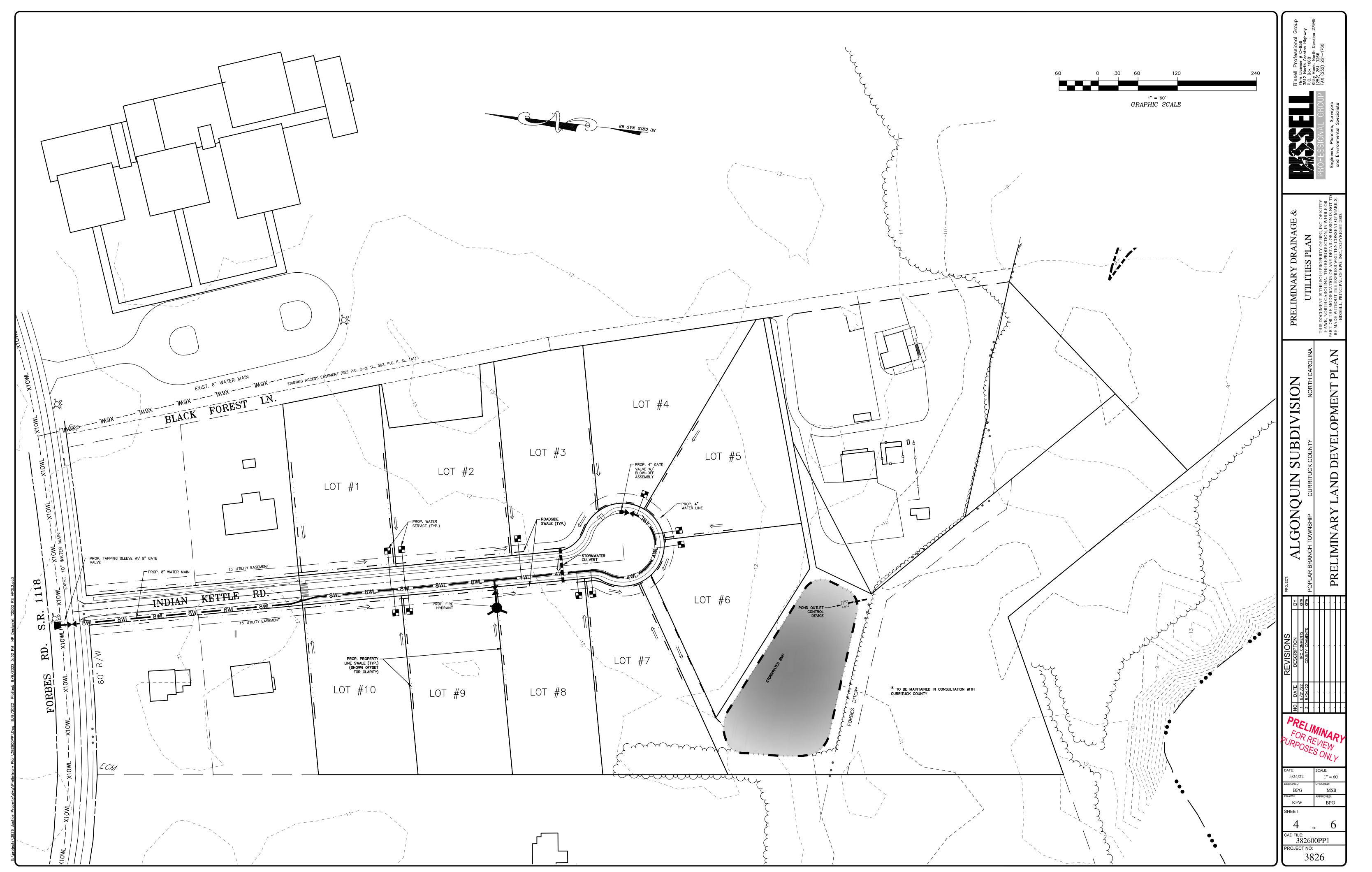


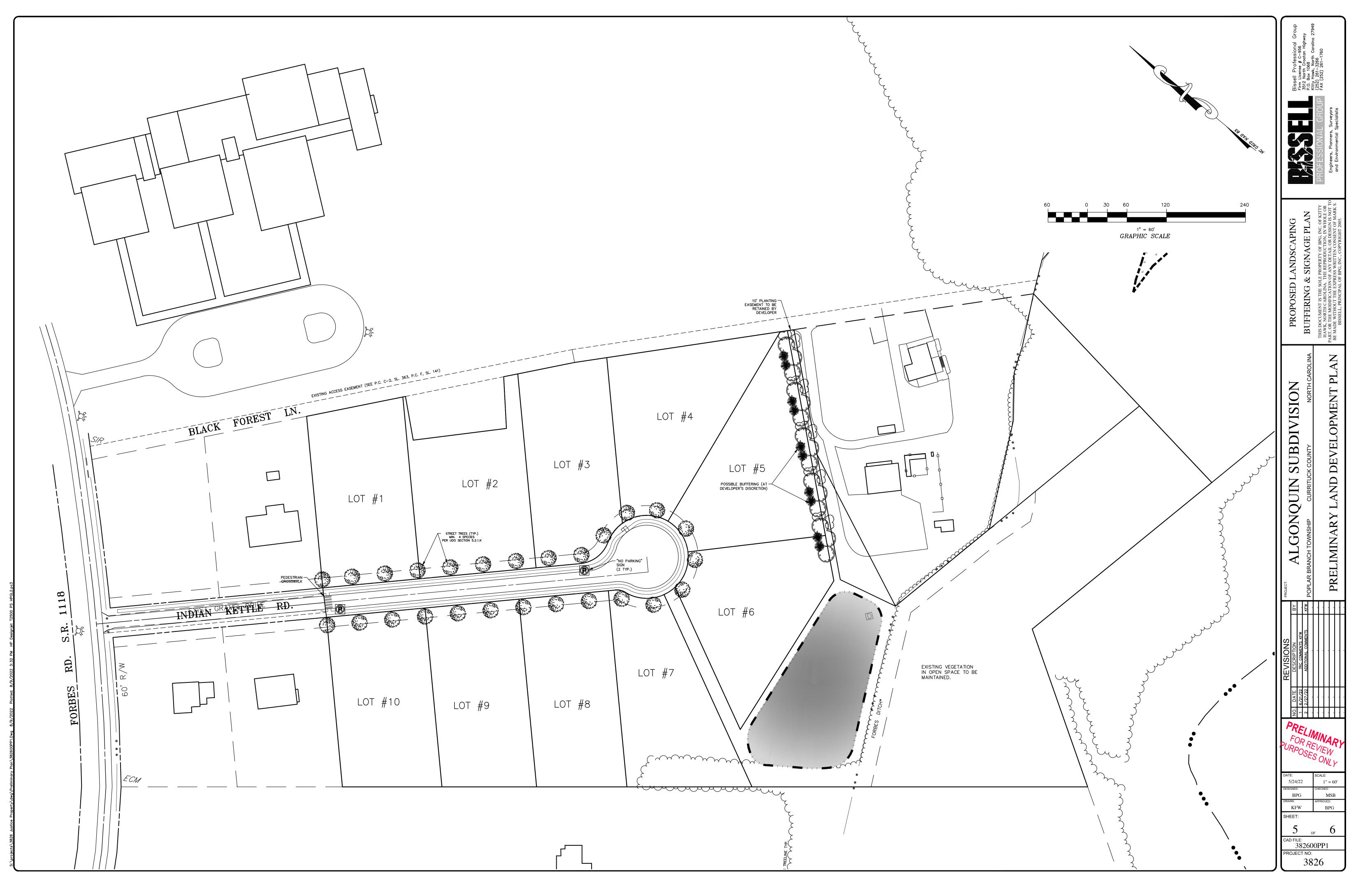
2
sio
ĭ≥
pq
ິ
uin
bud
۹ ۲
(PB 21-21
B
Ē
, Plat
<u></u>
Jar
nir.
≘.
Φ
Pre
nt: Pre
ment: Pre
chment: Pre
ttachment: Pre
Attachment: Pre

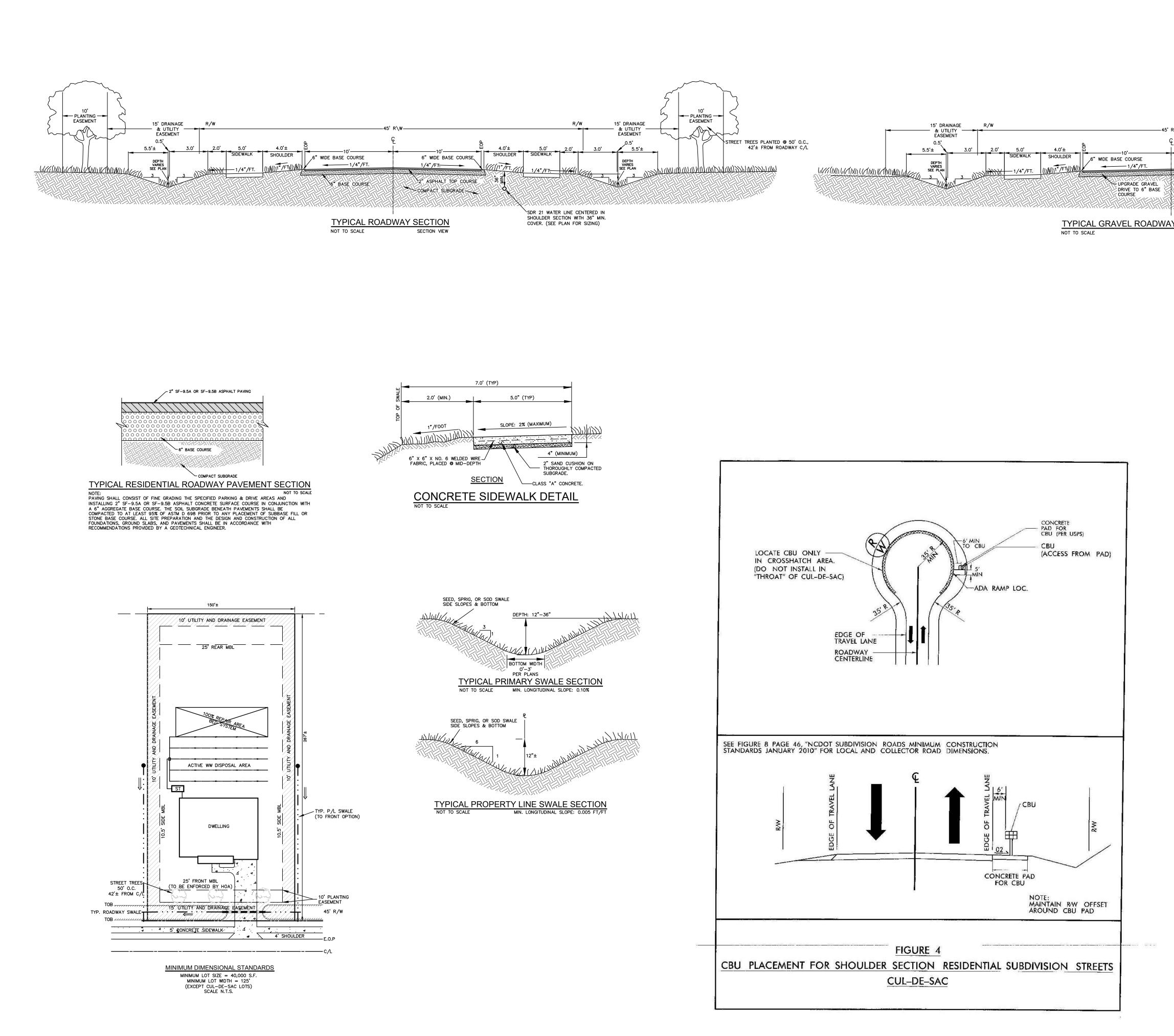
ND OILS LINE DE LOAMY SAND IN LOAMY SAND DUCAMY SAND DUCHT FINE SANDY LOAM RITUCK COUNTY LS DESCRIPTIONS	Enderstättige       Bissell Professional Group         Eirm License # C-956       5312 North Croatan Highway         DEDEESIONAL GROUP       S312 North Carolina 27949         Engineers, Planners, Surveyors       C552) 261-1760         Engineers, Planners, Surveyors       FAX (252) 261-1760         Engineers, Planners, Surveyors       Engineers, Planners, Surveyors
	EXISTING SITE FEATURES EXISTING SITE FEATURES & CONDITIONS PLAN THIS DOCUMENT IS THE SOLE PROPERTY OF BPG, INC. OF KITTY HAWK, NORTH CAROLINA. THE REPRODUCTION, IN WHOLE OR PART, OR THE MODIFICATION OF ANY DETAIL OR DESIGN IS NOT TO BE MADE WITHOUT THE EXPRESS WRITTEN CONSENT OF MARK S. BISSELL, PRINCIPAL OF BPG, INC., COPYRIGHT 2005.
	PROLET: POPLAR BRANCH TOWNSHIP CURRITUCK COUNTY NOTH CAPOLINA POPLAR BRANCH TOWNSHIP CURRITUCK COUNTY NOTH CAPOLINA PRELIMINARY LAND DEVELOPMENT PLAN
	NOISING BESCHIER BESCHIER FOR REVIEW FOR REVIEW SESS ONLY DATE: SCALE:
120 0 60 120 240 480 1" = 120'	$\begin{array}{c c} 5/24/22 & 1'' = 120'\\ \hline \text{DESIGNED:} & \text{CHECKED:}\\ \hline BPG & MSB\\ \hline \text{DRAWN:} & \text{APPROVED:}\\ \hline KFW & BPG\\ \hline \text{SHEET:}\\ \hline \hline 2 & _{OF} & 6\\ \hline \text{CAD FILE:}\\ \hline 382600PP1\\ \hline \text{PROJECT NO:}\\ \hline \end{array}$
GRAPHIC SCALE	3826



ttachment: Preliminary Plat (PB 21-21 Algonquin Subdivi







ĩ
sic
Ξ
g
ž
0) C
Ē
bu
8
Ā
(PB 21-21 AI
$\frac{1}{\Sigma}$
B
Ë
÷
7
ar
-i-i-i-i-i-i-i-i-i-i-i-i-i-i-i-i-i-i-i
i
Pre
-
B
men
chmen
ttachmen
Attachmen

Packet Pg. 37

R/W 15' DRAINAGE 4. UTILITY 6'' MIDE BASE COURSE 14"/FT 2' ASPHALT TOP COURSE SBOULDER COMPACT SUBGRADE SBC 21 WATER UNE CENTERED IN	Engineers, Planners, Surveyors       Eigen Professional Group         Firm License # C-956       5512 North Croaten Highway         PROFESSIONAL GROUP       Eigen Professional Group         Firm License # C-956       5512 Sel-356         Professional Group       Eigen Professional Group         Professional Group       Eigen Professional Group         Firm License # C-956       Eigen Professional Group         Professional Group       Eigen Professional Group         Professinal Group       Eigen Professional Gr
AY UPGRADE SECTION SECTION VIEW	TYPICAL CONSTRUCTIONDETAILSDETAILSTHIS DOCUMENT IS THE SOLE PROPERTY OF BPG, INC. OF KITTY HAWK, NORTH CAROLINA. THE REPRODUCTION, IN WHOLE OR PART, OR THE MODIFICATION OF ANY DETAIL OR DESIGN IS NOT TO BE MADE WITHOUT THE EXPRESS WRITTEN CONSENT OF MARK S. BISSELL, PRINCIPAL OF BPG, INC., COPYRIGHT 2005.
	EVISIONS DESCRIPTION DESCRIPTION DESCRIPTION MADIONAL OWNENIS REAL POPLAR BRANCH TOWNSHIP OPLAR BRANCH TOWNSHIP POPLAR
	NOILING       Image: Solution of the second se



Development Services Department 153 Courthouse Road, Suite 110 Currituck, North Carolina 27929 252-232-3055 FAX 252-232-3026

#### MEMORANDUM

То:	Joel and Stacy Justice Mark Bissell, P.E. Bissell Professional Group
From:	Planning Staff
Date:	June 9, 2022
Re:	Algonquin Preliminary Plat/Special Use Permit TRC Comments

The following comments have been received for the June 8, 2022, TRC meeting. The preliminary plat/special use permit requires Board of Commissioners action. Revisions shall be submitted in accordance with the 2022 Submittal Schedule. TRC comments are valid for six months from the date of the TRC meeting.

#### Planning (Jennie Turner, 252-232-6031 and Savannah Newbern, 252-232-6066) Reviewed

- 1. Special Use Permit required due to school capacity.
- 2. Please remove fee in lieu note on preliminary plat. Fee in lieu is calculated and due prior to recording final plat.
- 3. Please correct land area discrepancies across application documents, including use permit narrative, preliminary plat and stormwater narrative.
- 4. Please resolve lot of record inquiry for the Justice property. This may impact subdivision design.
- 5. Staff recommends that recombination occur prior to construction drawing submittal.
- Sidewalks are required along existing (where improvements are required to connect proposed subdivision) and proposed right-of-way of Indian Kettle Rd. UDO Section 5.6.2.A

Unless exempted in accordance with Section 5.6.2.E, Exemptions, or except where otherwise expressly stated, the standards in this section apply to all new development in the county, as well as to all street rights-of-way.

- UDO Section 5.6.10.A.1 Sidewalks shall be located within an existing public street right of way or an easement dedicated to the public and running parallel to the street. Pedestrian pathways and trails shall be located within open space set-asides.
- 7. Show access easement (dedicated to county) to the drainage easement along Forbes Ditch. Consider locating access easement on other side of Forbes Ditch to accommodate access.
- 8. It appears that backing into the street may be required to access CBU, this is prohibited by the UDO. Consider relocating CBU. Could location of CBU in area of Lot 2 also help with odd property shape proposed due to existing cemetery?
- 9. Please label existing cemetery.
- 10. Provide note on preliminary plat stating existing vegetation in open space shall be maintained.
- 11. Provide grading and drainage plans, including property line swales, ditch grades and slopes, driveway culvert elevations, and run-off calculations.

#### Approved with corrections

Need street parking signage. Cluster mailbox must meet ADA standards. Need blue reflective markers in center of road at hydrants. Need to have a discussion about fire hydrant located on private property and not in a ROW.

#### Currituck County GIS (Harry Lee, 252-232-4039)

#### Reviewed

Addresses will be assigned by GIS during the final plat review.

#### Currituck County Parks and Recreation (Jason Weeks, 252-232-3007)

No Comment

#### Currituck County Economic Development (Larry Lombardi, 252-232-6015)

Reviewed No comment

#### Currituck Soil and Stormwater (Dylan Lloyd, 252-232-3360)

Approved with Corrections

- 1) Will existing neighborhood street which is to be updated to DOT standards include roadside swales or ditches that convey into the new designed system?
- 2) Please include information on latest wetland delineation from Army Corps. I did see the email from the environmental specialist.
- 3) How deep is pond proposed to be?
- 4) What is timing of proposed ditch maintenance? Coordinate with me regarding area of ditch clearing.

#### Currituck County Public Utilities, Water (Dave Spence/Will Rumsey, 252-232-6060)

Reviewed

Water plans are good.

#### NC Division of Coastal Management (Charlan Owens, 252-264-3901)

No Comment

#### US Army Corps of Engineers (Anthony Scarbraugh, 910-251-4619)

#### Reviewed

Any impacts to jurisdictional waters or wetlands of the US require prior approval from the US Army Corps of Engineers.

#### Albemarle Regional Health Services (Joe Hobbs, 252-232-6603)

#### Reviewed

The owner/developer will need to consult with Kevin Carver RS at 252-232-6603 concerning septic system approval for each lot that makes up this proposed subdivision.

#### Mediacom (252-482-5583)

See attached letter.

#### **US Post Office**

Contact the local post office for mail delivery requirements.

#### NCDOT, David B. Otts, P.E.

#### **General Notes**

Consider using typical CBU layouts, proposed location will likely create conflict due to needing to drive directly across cul-de-sac to access CBU.

Sidewalks may be impacted during NCDOT ditch cleanout/maintenance, consider switching sidewalk and swale locations.

PB 21-21 Algonquin Preliminary Plat/Special Use Permit Page 2 of 4

# The following items are necessary for resubmittal:

- 2 full size copies of revised plans.
- 1- 8.5"x11" copy of all revised plans.
- 1- PDF digital copy of all revised documents and plans.

A special use permit hearing is an evidentiary hearing where the Board of Commissioners must make a Quasi-Judicial Decision.

- An evidentiary hearing will be held for the Board of Commissioners to gather competent, material, and substantial evidence to establish the facts of the case.
- All testimony is made under oath.
- The applicant or opposing parties shall establish written findings of fact and conclusions of law.
- Parties with standing may participate fully in the evidentiary hearing, including presenting evidence, cross-examining witnesses, objecting to evidence, and making legal arguments.
- Non-parties may present competent, material, and substantial evidence that is not repetitive.

Typical Special Use Permit (Evidentiary) Hearing at BOC

- Swearing in of witnesses/speakers
- Presentation by County Staff on Application
- Required Presentation by Applicant or Authorized Agent (20-25 minutes)

   Applicant to Present Findings of Fact
- Public Comment Period (typically 3 minutes each)
- Applicant Rebuttal (typically 5 minutes)
- BOC Deliberation & Decision

PB 21-21 Algonquin Preliminary Plat/Special Use Permit Page 3 of 4



Kim Mason, NC Area Director kmason@mediacomcc.com

Perquimans County

Washington County

Hertford

Tyrrell County

Columbia

Creswell

Plymouth

Roper

Winfall

216 B Shannonhouse Road Edenton NC, 27932 Edenton: 252-482-5583 Plymouth: 252-793-2491 Mobile: 252-497-0328

**RE: New Build & Development** 

Dear Development manager;

As you know the key need for all homes in this 21<sup>st</sup> Century is a solid internet connection, be it for business, education or entertainment, the public demand is here.

With this in mind, as you plan for your development and build out, we would like to encourage you to reach out to us, as you do for other essential utilities. It is most economical and reasonable for you to work with us and have this valuable infrastructure in advance of selling and building the homes. Any build out costs can easily be recouped as the lots are developed and make your neighborhoods more appealing to families and professionals.

We invite, you to partner with us and contact us locally. We will process a ROI for your location to determine partnership feasibility and estimated cost to ensure your development has access to the best internet services available.

Our key contacts are, Kim Mason, Director for North Carolina – information above and our construction coordinator Nathanial Harris at 252-793-5256 or 252-339-9375.

Mediacom launched 1-Gig broadband speeds in the following areas of North Carolina and operates customer service offices in Edenton and Plymouth.

Bertie County Martin County Chowan County Arrowhead / Chowan Beach Colerain Jamesville Kelford Northampton County Edenton Lewiston Conway Currituck County Powellsville Galatia Barco Roxobel Jackson Currituck Windsor Rich Square Grandy Camden County Seaboard Moyock Camden Severn Point Harbor Shiloh Woodland Poplar Branch South Mills Tulls Bay

#### About Mediacom Communications

Mediacom Communications Corporation is the 5<sup>th</sup> largest cable operator in the U.S. serving over 1.3 million customers in smaller markets primarily in the Midwest and Southeast. Mediacom offers a wide array of information, communications and entertainment services to households and businesses, including video, high-speed data, phone, and home security and automation. Through Mediacom Business, the company provides innovative broadband solutions to commercial and public sector customers of all sizes and sells advertising and production services under the OnMedia brand. More information about Mediacom is available at www.mediacomcable.com.

We look forward to partnering with you to ensure your projects are successful and your development has the best services available for your buyers.

<sup>Best regards,</sup> Kim Mason

Kim Mason Operations Director, North Carolina

PB 21-21 Algonquin Preliminary Plat/Special Use Permit Page 4 of 4

**Currituck County** 



Development Services Department 153 Courthouse Road, Suite 110 Currituck, North Carolina 27929 252-232-3055 FAX 252-232-3026

#### MEMORANDUM

То:	Joel and Stacy Justice Mark Bissell, P.E. Bissell Professional Group					
From:	Planning Staff					
Date:	June 9, 2022 June 23, 2022 Response to TRC comments					
Re:	Algonquin Preliminary Plat/Special Use Permit TRC Comments					

The following comments have been received for the June 8, 2022, TRC meeting. The preliminary plat/special use permit requires Board of Commissioners action. Revisions shall be submitted in accordance with the 2022 Submittal Schedule. TRC comments are valid for six months from the date of the TRC meeting.

#### Planning (Jennie Turner, 252-232-6031 and Savannah Newbern, 252-232-6066) Reviewed

- 1. Special Use Permit required due to school capacity. Acknowledged. The SUP application is included with the subdivision application.
- 2. Please remove fee in lieu note on preliminary plat. Fee in lieu is calculated and due prior to recording final plat. The fee in lieu note has been removed.
- 3. Please correct land area discrepancies across application documents, including use permit narrative, preliminary plat and stormwater narrative. The areas have been coordinated between these documents.
- 4. Please resolve lot of record inquiry for the Justice property. This may impact subdivision design. The results of a review of the deed and plat history of these parcels is attached. It is our opinion that the Justice home is on a lot of record that is separate from the property that is the subject of this request.
- 5. Staff recommends that recombination occur prior to construction drawing submittal. Agreed.
- 6. Sidewalks are required along existing (where improvements are required to connect proposed subdivision) and proposed right-of-way of Indian Kettle Rd.
  - UDO Section 5.6.2.A

Unless exempted in accordance with Section 5.6.2.E, Exemptions, or except where otherwise expressly stated, the standards in this section apply to all new development in the county, as well as to all street rights-of-way.

UDO Section 5.6.10.A.1

Sidewalks shall be located within an existing public street right of way or an easement dedicated to the public and running parallel to the street. Pedestrian pathways and trails shall be located within open space set-asides.

While we do not necessarily agree that these provisions require the installation of sidewalks in front of the existing lots on Indian Kettle Road, we are willing to accept the compromise that was offered at the pre-application conference to install a sidewalk along one side of the existing road, and will provide a crosswalk where the new road begins. The walkway is shown on the east side of the street, which will facilitate pedestrian access to the adjacent school property.

- 7. Show access easement (dedicated to county) to the drainage easement along Forbes Ditch. Consider locating access easement on other side of Forbes Ditch to accommodate access. The access easement is being dedicated to Currituck County, including the open space strip between lots 6 and 7 for access to the ditch. The easement needs to be on the south side of the ditch, or would be in the pond and would also extend onto the Justice home site.
- 8. It appears that backing into the street may be required to access CBU, this is prohibited by the UDO. Consider relocating CBU. Could location of CBU in area of Lot 2 also help with odd property shape proposed due to existing cemetery? The CBU has been relocated to lot 2 as suggested.
- 9. Please label existing cemetery. The cemetery has been labeled.
- 10. Provide note on preliminary plat stating existing vegetation in open space shall be maintained. The note has been added to the plat (sheets 1 and 5).
- 11. Provide grading and drainage plans, including property line swales, ditch grades and slopes, driveway culvert elevations, and run-off calculations. The general grading and drainage scheme is shown on sheet 4 as is customary at this stage of the review process; detailed grading and drainage plans with runoff calculations will be provided at the construction drawing review stage.

#### Currituck County Building and Fire Inspections (Bill Newns, 252-232-6023)

#### Approved with corrections

Need street parking signage. Cluster mailbox must meet ADA standards. Need blue reflective markers in center of road at hydrants. Need to have a discussion about fire hydrant located on private property and not in a ROW. No parking signs have been added to the plan. The revised mail area appears to meet ADA requirements; additional detail will be provided at the construction drawing stage. Blue reflectors will be provided. The drawing scale makes it appear the hydrant is located farther onto private property than the actual condition; it will be located in a utility easement just outside the right-of-way and beyond the proposed roadway swale.

#### Currituck County GIS (Harry Lee, 252-232-4039)

Reviewed

Addresses will be assigned by GIS during the final plat review. Acknowledged.

#### Currituck County Parks and Recreation (Jason Weeks, 252-232-3007)

No Comment

#### Currituck County Economic Development (Larry Lombardi, 252-232-6015)

Reviewed No comment

#### Currituck Soil and Stormwater (Dylan Lloyd, 252-232-3360)

Approved with Corrections

- Will existing neighborhood street which is to be updated to DOT standards include roadside swales or ditches that convey into the new designed system? Yes; the new roadway swales will be designed to accept and convey stormwater from the existing road to the new BMP.
- 2) Please include information on latest wetland delineation from Army Corps. I did see the email from the environmental specialist. When it has been determined that there are no wetlands on a property, it has customarily not been a requirement that a separate letter be provided by the COE. There are no wetlands and there is a dry ditch that does not qualify as WOTUS.
- 3) How deep is pond proposed to be? The pond depth will be based on attempting to achieve a cut and fill balance on the site when final grading plans are completed. It will be designed to have a minimum of 6' of water in the summertime for water quality reasons, and will likely be much deeper, on the order of 12-15'.
- 4) What is timing of proposed ditch maintenance? Coordinate with me regarding area of ditch clearing. As discussed, only minimal maintenance will be needed; this will be done as part of the overall site grading. A note about coordination has been added to plan sheet 4.

#### Currituck County Public Utilities, Water (Dave Spence/Will Rumsey, 252-232-6060)

PB 21-21 Algonquin Preliminary Plat/Special Use Permit Page 2 of 4

#### NC Division of Coastal Management (Charlan Owens, 252-264-3901)

No Comment

#### US Army Corps of Engineers (Anthony Scarbraugh, 910-251-4619)

#### Reviewed

Any impacts to jurisdictional waters or wetlands of the US require prior approval from the US Army Corps of Engineers. No impacts are proposed.

#### Albemarle Regional Health Services (Joe Hobbs, 252-232-6603)

#### Reviewed

The owner/developer will need to consult with Kevin Carver RS at 252-232-6603 concerning septic system approval for each lot that makes up this proposed subdivision. ARHS has provided lot evaluations for all of the proposed lots.

#### Mediacom (252-482-5583)

See attached letter.

#### US Post Office

Contact the local post office for mail delivery requirements. The plan has been sent to the post office.

#### NCDOT, David B. Otts, P.E.

#### **General Notes**

Consider using typical CBU layouts, proposed location will likely create conflict due to needing to drive directly across cul-de-sac to access CBU. The CBU has been relocated to lot 2 as suggested by County staff.

Sidewalks may be impacted during NCDOT ditch cleanout/maintenance, consider switching sidewalk and swale locations. Since there is no pedestrian easement along the existing lots, it will be necessary to locate the sidewalk within the right-of-way, so the ditch will need to be on the outside of the sidewalk. The HOA will be responsible for sidewalk maintenance.

#### The following items are necessary for resubmittal:

- 2 full size copies of revised plans.
- 1-8.5"x11" copy of all revised plans.
- 1- PDF digital copy of all revised documents and plans.

#### The appropriate number of copies is being included with this submittal.

A special use permit hearing is an evidentiary hearing where the Board of Commissioners must make a Quasi-Judicial Decision.

- An evidentiary hearing will be held for the Board of Commissioners to gather competent, material, and substantial evidence to establish the facts of the case.
- All testimony is made under oath.
- The applicant or opposing parties shall establish written findings of fact and conclusions of law.
- Parties with standing may participate fully in the evidentiary hearing, including presenting evidence, cross-examining witnesses, objecting to evidence, and making legal arguments.
- Non-parties may present competent, material, and substantial evidence that is not repetitive.

Typical Special Use Permit (Evidentiary) Hearing at BOC

- Swearing in of witnesses/speakers
- Presentation by County Staff on Application

- Required Presentation by Applicant or Authorized Agent (20-25 minutes)
  - Applicant to Present Findings of Fact
- Public Comment Period (typically 3 minutes each)
- Applicant Rebuttal (typically 5 minutes)
- BOC Deliberation & Decision

7.B.g

PB 21-21 Algonquin Preliminary Plat/Special Use Permit Page 4 of 4



Development Services Department 153 Courthouse Road, Suite 110 Currituck, North Carolina 27929 252-232-3055 FAX 252-232-3026

#### MEMORANDUM

To:	Joel and Stacy Justice Mark Bissell, P.E. Bissell Professional Group
From:	Planning Staff
Date:	July 14, 2022
Re:	Algonquin Preliminary Plat/Special Use Permit TRC Comments

The following comments have been received for the July 13, 2022, TRC meeting. The preliminary plat/special use permit requires Board of Commissioners action. Revisions shall be submitted in accordance with the 2022 Submittal Schedule. TRC comments are valid for six months from the date of the TRC meeting.

#### Planning (Jennie Turner, 252-232-6031 and Savannah Newbern, 252-232-6066) Reviewed

- 1. On the preliminary plat, please add back fee in lieu note regarding the requirement for fee in lieu, please remove fee in lieu calculations below the development notes. Fee in lieu is calculated and due prior to recording final plat. It appears staff's original TRC comment was not completely clear.
- 2. Please correct land area discrepancies across application documents, including use permit narrative, preliminary plat and stormwater narrative.
  - a. Please correct the total development area on the preliminary plat development notes. Documents appear to indicate that the area is 15.48 acres, please correct on all pages of preliminary plat.
- CBU proposed within private lot area in easement may present issues for lot coverage, setbacks, maximum driveway width and number of driveways for Lot 2. Please consider locating CBU in open space or street right of way. Additionally, the proposed location appears to conflict with the NCDOT Policy of September 1<sup>st</sup>, 2015, Location Requirements, regarding common area, utility and private stormwater easements.
- 4. Traditional major subdivisions in the SFM zoning district have a front setback of 20' enforced by Currituck County. Please clarify which entity will enforce the 25' MBL on the plat.
- 5. Consider providing a planting easement for the buffer depicted along the Justice property, open space, and Lot 5.
- 6. Please add this note to the plat:
  - a. (UDO Section 5.3.3.B.) In Easements or Around Fire Protection Facilities
    - Fences located within utility easements or around fire protection facilities shall receive written authorization from the easement holder or the county (as appropriate). The county shall not be responsible for damage to, or the repair or replacement of, fences that must be removed to access such easements or facilities.

Attachment: Algonquin PP TRC Comments 7.13.2022 (PB 21-21 Algonquin Subdivision)

# The following items are necessary for resubmittal:

- 2 full size copies of revised plans.
- 1- 8.5"x11" copy of all revised plans.
- 1- PDF digital copy of all revised documents and plans.

A special use permit hearing is an evidentiary hearing where the Board of Commissioners must make a Quasi-Judicial Decision.

- An evidentiary hearing will be held for the Board of Commissioners to gather competent, material, and substantial evidence to establish the facts of the case.
- All testimony is made under oath.
- The applicant or opposing parties shall establish written findings of fact and conclusions of law.
- Parties with standing may participate fully in the evidentiary hearing, including presenting evidence, cross-examining witnesses, objecting to evidence, and making legal arguments.
- Non-parties may present competent, material, and substantial evidence that is not repetitive.

Typical Special Use Permit (Evidentiary) Hearing at BOC

- Swearing in of witnesses/speakers
- Presentation by County Staff on Application
  - Required Presentation by Applicant or Authorized Agent (20-25 minutes)
    - Applicant to Present Findings of Fact
       Public Comment Pariad (trained)
- Public Comment Period (typically 3 minutes each)
   Applicant Debutter (typically 5 minutes)
- Applicant Rebuttal (typically 5 minutes)
- BOC Deliberation & Decision

•

PB 21-21 Algonquin Preliminary Plat/Special Use Permit Page 2 of 3



Kim Mason, NC Area Director

Perquimans County

Washington County

Hertford

Tyrrell County

Columbia

Creswell

Plymouth

Roper

Winfall

kmason@mediacomcc.com 216 B Shannonhouse Road Edenton NC, 27932 Edenton: 252-482-5583 Plymouth: 252-793-2491 Mobile: 252-497-0328

**RE: New Build & Development** 

Dear Development manager;

As you know the key need for all homes in this 21<sup>st</sup> Century is a solid internet connection, be it for business, education or entertainment, the public demand is here.

With this in mind, as you plan for your development and build out, we would like to encourage you to reach out to us, as you do for other essential utilities. It is most economical and reasonable for you to work with us and have this valuable infrastructure in advance of selling and building the homes. Any build out costs can easily be recouped as the lots are developed and make your neighborhoods more appealing to families and professionals.

We invite, you to partner with us and contact us locally. We will process a ROI for your location to determine partnership feasibility and estimated cost to ensure your development has access to the best internet services available.

Our key contacts are, Kim Mason, Director for North Carolina – information above and our construction coordinator Nathanial Harris at 252-793-5256 or 252-339-9375.

Mediacom launched 1-Gig broadband speeds in the following areas of North Carolina and operates customer service offices in Edenton and Plymouth.

Bertie County Martin County Chowan County Arrowhead / Chowan Beach Colerain Jamesville Kelford Northampton County Edenton Lewiston Conway Currituck County Powellsville Galatia Barco Roxobel Jackson Currituck Windsor Rich Square Grandy Camden County Seaboard Moyock Camden Severn Point Harbor Shiloh Woodland Poplar Branch South Mills Tulls Bay

#### About Mediacom Communications

Mediacom Communications Corporation is the 5<sup>th</sup> largest cable operator in the U.S. serving over 1.3 million customers in smaller markets primarily in the Midwest and Southeast. Mediacom offers a wide array of information, communications and entertainment services to households and businesses, including video, high-speed data, phone, and home security and automation. Through Mediacom Business, the company provides innovative broadband solutions to commercial and public sector customers of all sizes and sells advertising and production services under the OnMedia brand. More information about Mediacom is available at <a href="https://www.mediacomcable.com">www.mediacomcable.com</a>.

We look forward to partnering with you to ensure your projects are successful and your development has the best services available for your buyers.

<sup>Best regards,</sup> Kim Mason

Kim Mason Operations Director, North Carolina

PB 21-21 Algonquin Preliminary Plat/Special Use Permit Page 3 of 3

Packet Pg. 48

# **Currituck County**



Development Services Department 153 Courthouse Road, Suite 110 Currituck, North Carolina 27929 252-232-3055 FAX 252-232-3026

#### MEMORANDUM

То:	Joel and Stacy Justice Mark Bissell, P.E. Bissell Professional Group
From:	Planning Staff
Date:	July 14, 2022 Response dated July 28, 2022
Re:	Algonquin Preliminary Plat/Special Use Permit TRC Comments

The following comments have been received for the July 13, 2022, TRC meeting. The preliminary plat/special use permit requires Board of Commissioners action. Revisions shall be submitted in accordance with the 2022 Submittal Schedule. TRC comments are valid for six months from the date of the TRC meeting.

#### Planning (Jennie Turner, 252-232-6031 and Savannah Newbern, 252-232-6066) Reviewed

- On the preliminary plat, please add back fee in lieu note regarding the requirement for fee in lieu, please remove fee in lieu calculations below the development notes. Fee in lieu is calculated and due prior to recording final plat. It appears staff's original TRC comment was not completely clear. The note has been added back (note 16) and the calculation has been removed. Thank you for the clarification.
- 2. Please correct land area discrepancies across application documents, including use permit narrative, preliminary plat and stormwater narrative.
  - a. Please correct the total development area on the preliminary plat development notes. Documents appear to indicate that the area is 15.48 acres, please correct on all pages of preliminary plat. The plat has been corrected to 15.48 acres.
- 3. CBU proposed within private lot area in easement may present issues for lot coverage, setbacks, maximum driveway width and number of driveways for Lot 2. Please consider locating CBU in open space or street right of way. Additionally, the proposed location appears to conflict with the NCDOT Policy of September 1<sup>st</sup>, 2015, Location Requirements, regarding common area, utility and private stormwater easements. The CBU has been relocated to the cul-de-sac right-of-way in accordance with the NCDOT policy memo and in consultation with the NCDOT District Office.
- 4. Traditional major subdivisions in the SFM zoning district have a front setback of 20' enforced by Currituck County. Please clarify which entity will enforce the 25' MBL on the plat. The setback will be enforced by the HOA through covenants. A note has been added to the detail on sheet 6.
- 5. Consider providing a planting easement for the buffer depicted along the Justice property, open space, and Lot 5. The planting easement has been noted on sheet 5.
- 6. Please add this note to the plat:
  - a. (UDO Section 5.3.3.B.) In Easements or Around Fire Protection Facilities Fences located within utility easements or around fire protection facilities shall receive written authorization from the easement holder or the county (as appropriate). The county shall not be responsible for damage to, or the repair or replacement of, fences that must be removed to access such easements or facilities.+ This note has been added (Sheet 1, note 17).

- The following items are necessary for resubmittal:
  - 2 full size copies of revised plans.
  - 1- 8.5"x11" copy of all revised plans.
  - 1- PDF digital copy of all revised documents and plans.

The requisite number of copies and the cd are included with this resubmittal.

A special use permit hearing is an evidentiary hearing where the Board of Commissioners must make a Quasi-Judicial Decision.

- An evidentiary hearing will be held for the Board of Commissioners to gather competent, material, and substantial evidence to establish the facts of the case.
- All testimony is made under oath.
- The applicant or opposing parties shall establish written findings of fact and conclusions of law.
- Parties with standing may participate fully in the evidentiary hearing, including presenting evidence, cross-examining witnesses, objecting to evidence, and making legal arguments.
- Non-parties may present competent, material, and substantial evidence that is not repetitive.

Typical Special Use Permit (Evidentiary) Hearing at BOC

- Swearing in of witnesses/speakers
- Presentation by County Staff on Application
  - Required Presentation by Applicant or Authorized Agent (20-25 minutes) • Applicant to Present Findings of Fact
- Public Comment Period (typically 3 minutes each)
- Applicant Rebuttal (typically 5 minutes)
- BOC Deliberation & Decision

•

PB 21-21 Algonquin Preliminary Plat/Special Use Permit Page 2 of 3



Kim Mason, NC Area Director kmason@mediacomcc.com

216 B Shannonhouse Road Edenton NC, 27932 Edenton: 252-482-5583 Plymouth: 252-793-2491 Mobile: 252-497-0328

RE: New Build & Development

Dear Development manager;

As you know the key need for all homes in this 21<sup>st</sup> Century is a solid internet connection, be it for business, education or entertainment, the public demand is here.

With this in mind, as you plan for your development and build out, we would like to encourage you to reach out to us, as you do for other essential utilities. It is most economical and reasonable for you to work with us and have this valuable infrastructure in advance of selling and building the homes. Any build out costs can easily be recouped as the lots are developed and make your neighborhoods more appealing to families and professionals.

We invite, you to partner with us and contact us locally. We will process a ROI for your location to determine partnership feasibility and estimated cost to ensure your development has access to the best internet services available.

Our key contacts are, Kim Mason, Director for North Carolina – information above and our construction coordinator Nathanial Harris at 252-793-5256 or 252-339-9375.

Mediacom launched 1-Gig broadband speeds in the following areas of North Carolina and operates customer service offices in Edenton and Plymouth.

Bertie County Colerain Kelford	Martin County Jamesville Northampton County	Chowan County Arrowhead / Chowan Beach Edenton	Perquimans County Hertford Winfall
Lewiston	Conway	Currituck County	Tyrrell County
Powellsville	Galatia	Barco	Columbia
Roxobel	Jackson	Currituck	Washington County
Windsor	Rich Square	Grandy	Creswell
Camden County	Seaboard	Moyock	Plymouth
Camden	Severn	Point Harbor	Roper
Shiloh	Woodland	Poplar Branch	
South Mills		Tulls Bay	

#### About Mediacom Communications

Mediacom Communications Corporation is the 5<sup>th</sup> largest cable operator in the U.S. serving over 1.3 million customers in smaller markets primarily in the Midwest and Southeast. Mediacom offers a wide array of information, communications and entertainment services to households and businesses, including video, high-speed data, phone, and home security and automation. Through Mediacom Business, the company provides innovative broadband solutions to commercial and public sector customers of all sizes and sells advertising and production services under the OnMedia brand. More information about Mediacom is available at <a href="https://www.mediacomcable.com">www.mediacomcable.com</a>.

We look forward to partnering with you to ensure your projects are successful and your development has the best services available for your buyers.

Best regards, Kim Mason

Kim Mason Operations Director, North Carolina

PB 21-21 Algonquin Preliminary Plat/Special Use Permit Page 3 of 3

# **Conceptual Stormwater Management Narrative** Algonquin Subdivision

Jarvisburg, NC May 26, 2022

PRELIMINARY

# General

Algonquin Subdivision is a single family residential development to be located on a 15.48 acre parcel located on Indian Kettle Road of f of Forbes Road in Jarvisburg. The development will consist of 10 single family lots, with associated open space and infrastructure.

# **Summary of Existing Conditions**

The subject property is currently undeveloped and drains toward a single outlet (Forbes ditch) at the south side of the property, which then drains eastward off site.. Per the NRCS Soils Report, the soils in this area consist primarily of sandy loam and loam. These soil conditions do not lend themselves to the installation of stormwater infiltration systems. The existing field is relatively flat (existing surface elevations generally range from 10' to 12'), but is relatively well drained toward the Forbes ditch.

To ensure no negative impacts, both outfalls will be modeled.

# **Summary of Proposed Conditions**

While the soils are relatively well-drained, they do not readily support the installation of infiltration based stormwater management systems. Therefore, in order to meet Currituck County's Stormwater Management Ordinance requirements, a wet pond is proposed. This pond will be sized in accordance with Currituck County Stormwater Ordinance requirements to mitigate peak flows / mitigate increases in downstream water surface elevations associated with the proposed development. The pond will discharge via a control structure to the adjacent Forbes outfall ditch. The proposed roadway ditch will accept runoff from the lots and convey it to the proposed BMP.

Minimal grading is necessary to establish drainage within the subdivision. Lot line swales and roadway swales will convey surface drainage into the proposed stormwater management system.

7.B.j

(

Surface drainage from the lots will flow via shallow lot-line swales that will be installed to convey runoff to roadside swales. Lots are generally anticipated to be  $0.50^{\circ}$ -1.0' above existing grade, roads are anticipated to be at about 0.5' above grade, unimproved open space will be at grade, and stormwater improvements will be below grade. The permanent pool within the ponds is expected to be established at / normalize at an elevation of around 8', which will be confirmed during final design.

# **Engineering Design**

Once the preliminary plat is approved, the engineer will build a drainage model of the proposed development and incorporate it into a model of the existing outfall. The drainage model will demonstrate the interactions of the proposed system with the existing Forbes ditch system and will provide the basis for the sizing of the pond, sizing and layout of conveyances, and establishment of final grades throughout the subdivision. This model / design will then be presented to Currituck County for review as is customary in the Construction Drawing approval phase of the subdivision approval process.

#### **Mark Bissell**

#### Subject: 3826 Justice property delineation

From: Doug Dorman <dougdaec@gmail.com> Sent: Thursday, May 26, 2022 8:33 AM To: Mark Bissell <mark@bissellprofessionalgroup.com> Subject: Re: 3826 Justice property delineation

Mark,

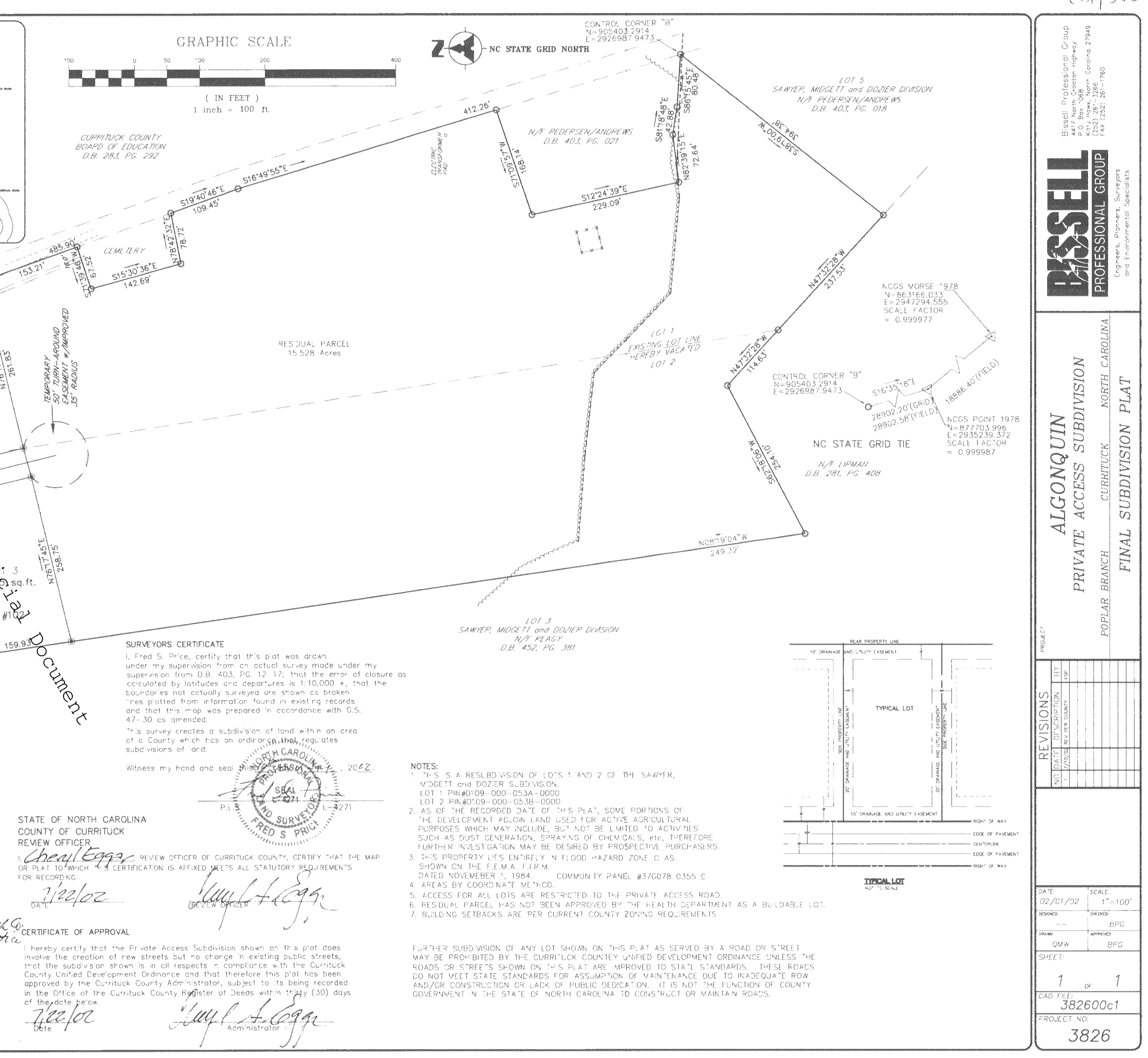
I have reviewed the Algonquin Subdivision property and have determined there are no wetlands within the boundaries of the 15.48 acre tract with the possible exception of the Forbes Ditch. The ditch within the 15.48 acre tract was dry at the time of my evaluation and did not have any signs of an ordinary high water mark, therefore it should not be considered jurisdictional by the US Army Corps of Engineers.

If you need additional information please let me know,

Sincerely,


Doug Dorman Atlantic Environmental Consultants, LLC PO Box 3266 Kitty Hawk, NC 27949 252-261-7707 office 252-599-2603 cell


CLASSICILICS) TEXABIC . In words were reacted the second states of the second se CUPRITUCK COUNTY BOAPD OF EDUCATION D.B. 283, PG. 292 Ľ) 0.0007007 9712 VICINITY MAP and a state of the second s CEME TERY CONTROL CORNER N=906782.2401 E=2926531.9876 282 LOT \_\_\_\_\_S'\_NON-ACCESS \_\_\_\_EA SEMENT 1263 40,005 sq.ft. QZ ' LOT 2 40,005 sq.ft. #1U.S (10'xZO' Sighten la Triongle <sup>n</sup> 5' NON-ACCESS Register Register EASEMENT. 40,00**(),** sq.ft LOI 1 40,005 sq.ft. D #162 #100 Carry and Van Harris 20 CERTIFICATE OF OWNERSHIP AND DEDICATION I hereby certify that I am the owner of the property. described hereon, which property is located within the subdivision regulation jurisdiction of Currituak County. Same 1 that I hereby freely adopt this plat of subdivision and dedicate to public use all crea shown on this plat as streets, alleys, wolks, parks, open space and easements, except those specifically indicated as private and that I will maintain all such oreas until the offer of STATE OF NORTH CAROLINA dedication is eccepted by the appropriate public COUNTY OF CURRITUCK outhority. All property shown on this plat as dedicated REVIEW OFFICER for public use shall be deemed to be dedicated for any public use outhorized by low when such other use is approved by the appropriate public authority in the public interest. Not and the second s FOR RECORDING. 1 Andrew C . 1 A 1/001 DAR CALOR Octe r Owrer , a notary public of Unity U.S. Simon. CERTIFICATE OF APPROVAL of hereby certify that Stare A Fush Jack Austrice personally oppeared before me this date and acknowledged the due execution of the foregoing certificate. Witness my hand and official sed this 22 day of Huy , 2007 Hotory Public .] Argusta and pressive service and pre of the,date below. 722/02 Déte 3-14-03 / My commission expires



I, Fred S. Price, certify that this plat was drawn under my supervision from an actual survey made under my ecloulated by latitudes and departures is 1:10,000 +, that the boundaries not actually surveyed are shown as broken. Thes plotted from information found in existing records and that this map was prepared in accordance with G.S. 47-30 cs amended.

of a County which has an ordinary all that, regulates





I hereby certify that the Privote Access Subdivision shown on this plat does involve the creation of new streets but no change in existing public streets, that the subdivision shown is in all respects in compliance with the Currituak County Unified Development Ordinance and that therefore this plat has been

7.B.I



# Currituck County Mainland Water Capacity Availability Form

County Contact Information

Will Runsey, Utilities Director 444 Maple Road Maple, NC 27956

Phone: 252.232.2769 Fox: 252.453.3721

. . . .

Website: https://co.currituck.nc.us/departments/water/

#### Request

This request is for:

- Single Family Residence
- Residential Development
- Non-residential

**Owner** Information

Name(s): Joel K. & Stacy A. Justice

Mailing Address: PO Box 208, Grandy, NC 27939

E-Mail Address: joel@bluewaterrestoration.com

Phone Number: Jcel 252-202-4000 Stacy 252-491-2500

Applicant information (If different from Owner)

Name(s): Same

Mailing Address:\_\_\_\_\_

E-mail Address:

Phone Numberr

-	B	8.	r	n	1

Parcei Information PIN(s): 0109-000-053F-0000 0109-000-053E-0000 Street Address: Indian Kettle Road Project Information Name of Project: Algonquin Number of Units: 10 Projected Daily Project Demand (gpd): 4000 Anticipated Water Access Date: 1/2023 Applicant's Signature declare, that to the best of my knowledge, the information provided herein is true, correct, and complete. 5-25-2022 Property Owner/Applicant Signature Date Juita Note: Water connection ana/or developmental fees are due at building permit application. See the Currituck County Master Fee Schedule for rates. nttps://co.currituck.nc.us/master-fee-schedule/ For Office Use Only Water capacity is available for this project. Water capacity is not available for this project. 22 Utilities Director Date County Manager This capacity availability is valid for one year from approval date.

7.B.n

#### Applicant:

Joel Justice PO Box 208 Grandy, NC 27939 Owner: Joel Justice PO Box 208 Grandy, NC 27939

# Site Location: Lot 1 Indian Kettle Road Poplar Branch, NC 27965

GPD:	<sup>**</sup> 360 <sup>+</sup>	LTAR:	0.500	Classification:	Provisionally Suitable
f unsi	itable, the	<u>site may be</u>	reclassifi	ed to provisionally	suitable with the following modification(s):
		•	•	.' -	· · · · · · · · · · · · · · · · · · ·
	,	-	т., -		-
<u>To obt</u>	<u>ain an Auth</u>	orization to	<u>Construc</u>	:t:	
	mit a plat or ctures and c		ing of the l	ot, showing location	and dimensions of all property lines, proposed
* Pay	permit fee o	of \$225			,
•	••	,			
Comm	ents:				
				-the temple energies Or -	
Filli	nouse pad h	iaher than fi	inished ser	Juc lank orage. Sea	sonal Soil Wetness 30"

Carver, Kevin

Date: 05/09/2022

#### Applicant:

Joel Justice PO Box 208 Grandy, NC 27939 Owner: Joel Justice PO Box 208 Grandy, NC 27939

#### Site Location:

L012 Indian Kettle Road Poplar Branch, NC 27965

GPD:	360	LTAR:	0.500	Classification:	PS Shallow Placement
lf unsu	uitable, the	site may be	reclassifi	ed to provisionally	suitable with the following modification(s):
		ment - Type I			
To_obt	ain an Aut	horization to	Construc	t:	
* Sub		or scale drawi			and dimensions of all property lines, proposed
* Pay	permit fee	of \$225			
Comm	ents:				
Fill I	nouse pad	higher than fi	nished sep	otic tank grade, Sea	sonal Soil Wetness 24"

EHS:

Carver, Kevin

Date: 05/09/2022

#### Applicant:

Joel Justice PO Box 208 Grandy, NC 27939 Owner: Joel Justice PO Box 208 Grandy, NC 27939

## Site Location:

Indian Kettle Road Lot 3 Poplar Branch, NC 27965

GPD;	360	LTAR:	0.500	Classification:	Provisionally Suitable	_

#### If unsuitable, the site may be reclassified to provisionally suitable with the following modification(s):

#### To obtain an Authorization to Construct:

- \* Submit a plat or scale drawing of the lot, showing location and dimensions of all property lines, proposed structures and driveways
- \* Pay permit fee of \$225

#### Comments:

Fill house pad higher than finished septic tank grade, Seasonal Soil Wetness 30"

Carver, Kevin

Date: 05/09/2022

# Applicant:

Joel Justice PO Box 208 Grandy, NC 27939 Owner: Joel Justice PO Box 208 Grandy, NC 27939

# Site Location:

Indian Kettle Road Lot 4 Poplar Branch, NC 27965

GPD:	360	LTAR:	0.500	Classification:	Provisionally Suitable	

# If unsuitable, the site may be reclassified to provisionally suitable with the following modification(s):

#### To obtain an Authorization to Construct:

- \* Submit a plat or scale drawing of the lot, showing location and dimensions of all property lines, proposed structures and driveways
- \* Pay permit fee of \$225

#### Comments:

Fill house pad higher than finished septic tank grade, Seasonal Soil Wetness 36"

Carver, Kevin

Date: 05/09/2022

7.B.n

#### Applicant:

Joel Justice PO Box 208 Grandy, NC 27939 Owner: Joel Justice PO Box 208 Grandy, NC 27939

# Site Location: Indian Kettle Road Poplar Branch, NC 27965

GPD:	360	LTAR:	0.500	Classification:	Provisionally Suitable	

# If unsuitable, the site may be reclassified to provisionally suitable with the following modification(s):

#### To obtain an Authorization to Construct:

- \* Submit a plat or scale drawing of the lot, showing location and dimensions of all property lines, proposed structures and driveways
- \* Pay permit fee of \$225

#### Comments:

Fill house pad higher than finished septic tank grade, Seasonal Soil Wetness 36"

Carver, Kevin

Date: 05/09/2022

#### **Applicant:**

Joel Justice PO Box 208 Grandy, NC 27939 Owner: Joel Justice PO Box 208 Grandy, NC 27939

Site Location:	1 1	1
Indian Kettle Road	604	ų,
Poplar Branch, NC 27	965	

GPD: 360 LTAR: 0.500 Classification: Provisionally Suitable

If unsuitable, the site may be reclassified to provisionally suitable with the following modification(s):

#### To obtain an Authorization to Construct:

- \* Submit a plat or scale drawing of the lot, showing location and dimensions of all property lines, proposed structures and driveways
- \* Pay permit fee of \$225

#### Comments:

Fill house pad higher than finished septic tank grade, Seasonal Soil Wetness 36"

Carver, Kevin

Date: 05/09/2022

THIS APPROVAL WILL BECOME VOID AFTER 12 MONTHS AND A NEW APPLICATION WILL BE NECESSARY.

Packet Pg. 63

#### Applicant:

Joel Justice PO Box 208 Grandy, NC 27939 Owner: Joel Justice PO Box 208 Grandy, NC 27939

<u>Site Location:</u>	Lot	7
Indian Kettle Road	· <sup>(3</sup> -1)	•
Poplar Branch, NC 279	65	

GPD: 360 LTAR: 0.500

Classification: Provisionally Suitable

If unsuitable, the site may be reclassified to provisionally suitable with the following modification(s):

#### To obtain an Authorization to Construct:

- \* Submit a plat or scale drawing of the lot, showing location and dimensions of all property lines, proposed structures and driveways
- \* Pay permit fee of \$225

#### Comments:

Fill house pad higher than finished septic tank grade, Seasonal Soil Wetness 36"

EHS:

Carver, Kevin

Date: 05/09/2022

#### Applicant:

Joel Justice PO Box 208 Grandy, NC 27939 Owner: Joel Justice PO Box 208 Grandy, NC 27939

# Site Location: Indian Kettle Road Poplar Branch, NC 27965

GPD:	360	LTAR:	0.500	Classification:	PS w/Fill	

# If unsuitable, the site may be reclassified to provisionally suitable with the following modification(s):

\* Fill Area 80 ft. by 50 ft. with 16 in. of Sand

## To obtain an Authorization to Construct:

- \* Submit a plat or scale drawing of the lot, showing location and dimensions of all property lines, proposed structures and driveways
- \* Pay permit fee of \$225

#### Comments:

Fill house pad higher than finished septic tank grade, Seasonal Soil Wetness 20"

Carver, Kevin

Date: 05/09/2022

Attachment: Septic Lot Evaluations (PB 21-21 Algonquin Subdivision)

#### Applicant:

Joel Justice PO Box 208 Grandy, NC 27939 Owner: Joel Justice PO Box 208 Grandy, 27939

Site Location:	Lot	9
Indian Kettle Road		•
Poplar Branch, NC	27965	

GPD:	360	LTAR:	0.500	Classification:	PS w/Fill
lf unsu	litable, the	e site may be	reclassif	ed to provisionally	suitable with the following modification(s):
* Fill A	Area 80 ft.	by 50 ft. with	16 in. of S	Sand	
To obt	ain an Aud	h a vimati a a ta		•	
	ain an Aut	horization to	Construc	<u>::</u>	
		or scale drawi driveways	ing of the l	ot, showing location	and dimensions of all property lines, proposed
* Pay	permit fee	of \$225			
Comm	ents:				
Fill h	nouse pad	higher than fi	inished se	ptic tank grade, Sea	sonal Soil Wetness 20"

EHS:

Carver, Kevin

Date: 05/09/2022

#### Applicant:

Joel Justice PO Box 208 Grandy, NC 27939 Owner: Joel Justice PO Box 208 Grandy, NC 27939

### Site Location: Indian Kettle Road Poplar Branch, NC 27965

GPD:	360	LTAR:	0.500	Classification:	PS w/Fill	
		-				

#### If unsuitable, the site may be reclassified to provisionally suitable with the following modification(s):

\* Fill Area 80 ft. by 50 ft. with 16 in. of Sand

#### To obtain an Authorization to Construct:

\* Submit a plat or scale drawing of the lot, showing location and dimensions of all property lines, proposed structures and driveways

\* Pay permit fee of \$225

#### Comments:

Fill house pad higher than finished septic tank grade, Seasonal Soil Wetness 20"

EHS:

Carver, Kevin

Date: 05/09/2022

#### THIS APPROVAL WILL BECOME VOID AFTER 12 MONTHS AND A NEW APPLICATION WILL BE NECESSARY.

Bertie (252) 794-5303 Camden (252) 338-4460 Chowan (252)482-1199 Currituck (252) 232-6603 Gates (252) 357-1380 Pasquotank (252) 338-4490 Perquimans (252) 426-2100



Currituck County Agenda Item Summary Sheet

Agenda ID Number - (ID # 3518)

**Agenda Item Title:** Ordinance Amending Section 10-64 of the Currituck County Code of Ordinances Providing for Issuance of User Permits to County Residents and Property Owners for the Operation of Utility Terrain Vehicles on the Beach

Submitted By: Leeann Walton - County Manager

Presenter of Item:

Board Action: Action

**Brief Description of Agenda Item:** 

Amendment to allow the operation of UTVs by Currituck County residents and property owners on the county's beaches. Currently, language in the Code of Ordinances prohibits the operation of any UTV on the beach area.

Potential Budget Affect: N/A

Is this item regulated by plan, regulation or statute? No

Manager Recommendation:

# AN ORDINANCE OF THE CURRITUCK COUNTY BOARD OF COMMISSIONERS AMENDING SECTION 10-64 OF THE CURRITUCK COUNTY CODE OF ORDINANCES PROVIDING FOR ISSUANCE OF USER PERMITS TO COUNTY RESIDENTS AND PROPERTY OWNERS FOR THE OPERATION OF UTILITY TERRAIN VEHICLES ON THE BEACH

6 WHEREAS, pursuant to N.C. Gen. Stat. §153A-121 a county may by ordinance 7 define, regulate, prohibit, or abate acts, omissions, or conditions detrimental to the 8 health, safety, or welfare of its citizens and the peace and dignity of the county; and

9 WHEREAS, pursuant to N.C. Gen. Stat. §153A-145.3 a county may, by ordinance, define, prohibit, regulate, or abate acts, omissions, or conditions upon the 10 State's ocean beaches and prevent or abate any unreasonable restriction of the 11 public's right to use the State's ocean beaches; may regulate, restrict, or prohibit the 12 placement, maintenance, location or use of equipment, personal property, or debris 13 upon the State's ocean beaches; and may otherwise enforce any ordinance adopted 14 pursuant to this section or any other of provision of law upon the State's ocean 15 beaches located within the county's jurisdictional boundaries; and 16

WHEREAS, pursuant to Section 1 of Chapter 875 of the 1985 Session Laws, as
amended by S.L. 1998-64 and S.L. 2001-33 the county may by ordinance regulate,
restrict, and prohibit the use of dune or beach buggies, jeeps, motorcycles, cars,
trucks, or any other form of power-driven vehicle specified by the county's governing
board on the foreshore, beach strand and barrier dune system; and

- 22 WHEREAS, the Board of Commissioners finds as follows:
- a. Approximately 23 mile of Currituck County fronts the Atlantic Ocean.
  Of those 23 miles, approximately 11 miles are only accessible by fourwheel drive motor vehicles traveling along the ocean beach in an area
  known as the off-road area of the county.
- b. There are approximately 3,000 platted lots located in the off-road area of the county.
- c. Particularly during late Spring, Summer and early Fall, the off-road
  area of the county attracts large numbers of motor vehicles and
  persons recreating on the ocean beach.
- d. Due to the large numbers of motor vehicles traversing the ocean beach,
  which is the main north-south travel way, and recreating persons
  interacting with and exposed to heavy motor vehicle traffic, there
  exists a condition hazardous to the health, safety and welfare of the
  general public that must and can be addressed, by the reduction of
  motor vehicle traffic on the ocean beach.

38

NOW, THEREFORE, BE IT ORDAINED by the Board of Commissioners for
 the County of Currituck, North Carolina as follows:

PART I. The Code of Ordinances, Currituck County, North Carolina is amended by
rewriting Section 10-64 of the Code of Ordinances to read as follows:

# 5 Sec. 10-64. – User Permit system.

(a) This section shall be applicable for those areas of Currituck County, including, but not limited to, the beach strand and foreshore areas, located from the Dare/Currituck line to the North Carolina/Virginia line.

8 9

6

7

(b) County residents and property owners desiring to operate a moped, 10 motorcycle or off-road vehicles, including but not limited to, all-terrain vehicle, 11 utility vehicle, recreational off-highway vehicle, multipurpose off-highway 12 utility vehicle, utility terrain vehicle, side-by-side vehicle, or other off-road 13 vehicle, ("ORV"), on the areas covered by this section shall obtain a user permit 14 15 from the county manager or county manager's designated representative. User 16 permits may be obtained at times and places designated by the county manager. 17

(c) Any person parking a motor vehicle, other than a moped, motorcycle or
 ORV, on the area covered by this section from the last Saturday in April to the
 first Saturday in October shall have first obtained from the county manager or
 county manager's designated representative a user parking permit which must
 be prominently displayed when parking on the area covered by this section. User
 <u>Pparking permits may be obtained at times and places designated by the county</u>
 manager.

25

(d) County residents may obtain for no fee two annual user permits for 26 operation of a moped, motorcycle or ORV owned by them upon making 27 28 application as provided in subsection (b) above and upon showing proof of 29 liability insurance and ownership for the moped, motorcycle or ORV. Nonresident property owners may obtain at no fee a maximum of two annual user 30 permits for operation of a moped, motorcycle or ORV owned by them upon 31 making application as provided in subsection (b) above and showing proof of 32 liability insurance and ownership for the moped, motorcycle or ORV. Liability 33 34 insurance coverage on the moped, motorcycle or ORV shall be maintained continuously throughout the term of the user permit. 35

(e) County residents and non-resident property owners shall prominently
display a county issued and designated user parking permit at all times when
parking a motor vehicle, other than a moped, motorcycle or ORV, on the area
covered by this section. Liability insurance on the motor vehicle shall be
maintained continuously throughout the term of the permit.

42

(f) Persons who own a dwelling north of the North Beach Access Ramp may obtain for no fee two additional user parking permits assigned to the physical address of their dwelling for terms adopted by the board of commissioners upon making application in subsection (b) above and showing proof of ownership.

5 6 7

1 2

3 4

8 9

10

11

12 13

18

(g) Persons other than county-residents and non-resident property owners may obtain a user parking permit for a motor vehicle, other than a moped, motorcycle or ORV, upon payment of a fee and for a term adopted by the board of commissioners, making application as provided in paragraph (b) of this section, and acknowledgement that they have read and are familiar with county beach driving ordinances. Liability insurance on the motor vehicle shall be maintained continuously throughout the term of the user parking permit.

(h) County residents and property owners, operating mopeds, motorcycles
or ORVs shall ensure that these vehicles have a valid permit prominently
displayed at all times while operating, or parked, on the Currituck County outer
banks, beach foreshore or beach strand.

Any sworn law enforcement officer with jurisdiction is authorized to take 19 (i) possession of any user permit or user beach parking permit issued pursuant to 20 21 this section upon expiration, revocation, cancellation, or suspension thereof, or which is fictitious, or which has been unlawfully or erroneously issued, which 22 has been unlawfully used or upon issuance of citation for violation of section 10-23 59 of this Code. Any law enforcement officer who seizes a user permit or user 24 25 parking permit pursuant to this section shall report the seizure to the county manager's office within 48 hours of the seizure and shall return the permit to 26 the county manager's office within seven business days of the seizure unless the 27 permit is deemed evidence in another pending matter. 28

29

34

(j) The county manager or county manager's designee shall refuse issuance of
 a user permit or user parking permit under this section for a period of one year
 following seizure of a permit by a law enforcement officer pursuant to this
 section.

(k) An appeal of seizure of a user permit or user parking permit under this section shall be made to the county manager by filing a written notice of appeal, specifying with particularity the grounds upon which the appeal is made, no later than ten days from the date of the seizure. The county manager or county manager's designee shall fix a reasonable time for the hearing of the appeal, shall give due notice to all parties and shall render a decision within a reasonable time.

42

(1)The county manager is directed and authorized to establish forms, procedures, and directives as may be required to implement this permit system and ensure that it is run in an effective, safe, and fair manner.

4 5 6

7

8 9

10

11 12

13

14

15

1 2

3

(m) This section shall not apply to:

(1)Activity under a Coastal Area Management Act (CAMA) permit requiring access to the beach and authorized by the county permitting officer;

(2)County employees, county contractors, county vehicles or emergency vehicles or drivers of such vehicles, which may be required to enter upon the beach in the performance of their official duties or a governmental agency, its employees, agents, contractors and subcontractors and their motor vehicles when engaged in beach restoration or protection work or conducting scientific research or animal preservation studies or operations:

16 17

18 19

20 21

24

42

(3)Commercial fishermen;

(4)Hunters possessing valid hunting licenses while engaged in an active hunt or State or federal property located on the Currituck outer banks; or

(5)Outdoor tour operators with a valid license issued under Article IV, 22 Chapter 8 of this Code when actively engaged in an outdoor tour. 23

25 (n) Violation of section. Notwithstanding Sec. 10-54 of this code, a violation of this section shall be a civil violation subjecting the offender to a civil penalty in 26 the amount of \$75.00 and shall not constitute a misdemeanor or infraction 27 enforceable under G.S. 14-4. 28

PART II. Severability. All ordinances or parts of ordinances in conflict with this 29 ordinance are hereby repealed. Should a court of competent jurisdiction declare this 30 ordinance or any part of this ordinance to be invalid, such decision shall not affect 31 the remaining provisions of this ordinance or the Code of Ordinances of the County 32 of Currituck, North Carolina. 33

- 34 PART III. This ordinance is effective upon its adoption.
- 35 ADOPTED at the second reading this 15<sup>th</sup> day of August, 2022. 36 37 38 39 Michael H. Payment, Chairman 40 41 ATTEST:

1	
2	
3	Leeann Walton, Clerk to the Board
4	
5	APPROVED AS TO FORM:
6	
7	Megan E. Morgan, County Attorney
8	
9	Date adopted:
10	
11	Motion to adopt by Commissioner
12	Second by Commissioner
13	Vote: AYES NAYS



Agenda ID Number – (ID # 3519)

**Agenda Item Title:** Ordinance Amending the Code of Ordinances by Adding Section 12-70 Providing for the Penalty for Operating Golf Carts on Public Streets and Roads in Violation of Chapter 12, Article V, of the Code of Ordinances

Submitted By: Leeann Walton - County Manager

Presenter of Item:

Board Action: Action

Brief Description of Agenda Item:

Amendment to provide for a penalty for the illegal operation of golf carts noted in Chapter 12, Article V, Currituck County Code of Ordinances.

Potential Budget Affect: N/A

Is this item regulated by plan, regulation or statute? No

# 1AN ORDINANCE OF THE CURRITUCK COUNTY BOARD OF2COMMISSIONERS AMENDING THE CURRITUCK COUNTY CODE OF3ORDINANCES BY ADDING SECTION 12-70 PROVIDING FOR THE4PENALTY FOR OPERATING GOLF CARTS ON PUBLIC STREETS AND5ROADS IN VIOLATION OF CHAPTER 12, ARTICLE V OF THE CODE OF6ORDINANCES

7

8 WHEREAS, pursuant to N.C. Gen. Stat. §153A-245 a county may regulate 9 the operation of golf carts on any public street, road or highway where the speed 10 limit is 35 miles per hour or less;

NOW, THEREFORE, BE IT ORDAINED by the Board of Commissioners for
 the County of Currituck, North Carolina as follows:

PART I. That the Code of Ordinances, Currituck County, North Carolina is
amended by adding Sec. 12-70 to Chapter 12, Article V. Operation of Golf Carts on
Public Streets and Roads to read as follows:

## 16 ARTICLE V. OPERATION OF GOLF CARTS ON PUBLIC STREETS AND ROADS

## 17 Sec. 12-70. Violation of Article.

- A violation of this article shall be a civil violation subjecting the offender to a
   civil penalty in the amount of \$75.00 and shall not constitute a misdemeanor or
   infraction enforceable under G.S. 14-4.
- PART II. All ordinances or parts of ordinances in conflict with this ordinance arehereby repealed
- 23 PART III. This ordinance is effective upon its adoption.
- 24 25 26 ADOPTED at the second reading this 15<sup>th</sup> day of August, 2022. 27 28 29 Michael H. Payment, Chairman 30 ATTEST: 31 32 33 34 Leeann Walton 35 Clerk to the Board 36 37 38

8.B.a	
	tachment: Ordinance Amending Golf Cart Ordinance Penalty Provision (Ordinance Amendment-Amendment-Penalty for Operating Golf
	Atta

1	APPROVED AS TO FORM:
2	
3	
4	Megan E. Morgan
5	County Attorney
6	
7	Date adopted:
8	
9	Motion to adopt by Commissioner
10	Second by Commissioner
11	Vote: <u>AYES</u> NAYS

12 S:\Legal\Ordinances\



Agenda ID Number - (ID # 3533)

**Agenda Item Title:** Resolution Authorizing Sole Source Purchase of Mueller/Hersey Water Meters from Water Works Supply, Inc. dba Water Works, Inc. through Sole Source Purchase Pursuant to NC G.S. §143-129(e)(6)

Submitted By: Leeann Walton - County Manager

Presenter of Item:

Board Action: Action

Brief Description of Agenda Item:

Request for Sole Source Purchase of Hersey Water Meters to maintain standardization and compatibility of equipment.

Potential Budget Affect: Budgeted funds

Is this item regulated by plan, regulation or statute? No



**COUNTY OF CURRITUCK** 

## RESOLUTION AUTHORIZING THE PURCHASE OF MUELLER/HERSEY WATER METERS FROM WATER WORKS SUPPLY, INC. DBA WATER WORKS, INC. THROUGH SOLE SOURCE PURCHASE PURSUANT TO N.C. GEN. STAT. §143-129(e)(6)

WHEREAS, N.C. Gen. Stat. §143-129(e)(6) authorizes a unit of local government to purchase apparatus, supplies, materials or equipment when standardization or compatibility is an overriding consideration; and

WHEREAS, proper functioning of the County's Southern Outer Banks Water System (SOBWS) requires replacement meters compatible with existing systems equipment; and

WHEREAS, as the sole and exclusive distributor of Mueller/Hersey water meters and required antennas in the State of North Carolina, Water Works Supply, Inc. dba Water Works, Inc. is the only entity capable of providing the county with meters and antennas compatible with current SOBWS equipment and operational systems, and

WHEREAS, the County's SOBWS has been using Water Works Supply, Inc. dba Water Works, Inc. to construct, develop and upgrade its system; and

WHEREAS, the County's SOBWS needs replacement water meters and antennas and Water Works Supply, Inc. dba Water Works, Inc. is supplier of compatible water meters; and

WHEREAS, Water Works Supply, Inc. dba Water Works, Inc. is supplying the County's SOBWS with three hundred (300) 5/8x3/4, 420, SG, ME8, IB, 5'NIC (Part# VEGB213N) and three hundred (300) MiNode M Water MIU (Part# MSW-NODE5-1P-05) at a total cost per meter of \$183.35; and

NOW, THEREFORE, BE IT RESOLVED by the Board of Commissioners for Currituck County, North Carolina as follows:

Section 1. The County of Currituck is authorized to enter into a contract in the amount of \$58,717.84 with Water Works Supply, Inc. dba Water Works, Inc. for the sole source purchase of 5/8x3/4, 420, SG, ME8,IB,5'NIC (Part# VEGB213N) and MiNode M Water MIU (Part# MSW-NODE5-1P-05) water meters in accordance with the sole source provision requirements set forth by N.C. Gen. Stat. \$143-129(e)(6). Further, the County Manager is authorized to execute the agreement with Water Works Supply, Inc. dba Water Works, Inc. for the acquisition apparatus, materials, and equipment acquisition described in this resolution and the proposed contract.

Section 2. This resolution shall be effective upon its adoption. This the \_\_\_\_\_ day of \_\_\_\_\_ 20\_\_.

Michael H. Payment, Chairman Board of Commissioners

ATTEST:

Leeann Walton Clerk to the Board of Commissioners

(COUNTY SEAL)



10210 Statesville Blvd.

P. O. Box 128

Cleveland, NC 27013

Office: 704.278.2221 Fax: 704.278.9616

February 3, 2022 Currituck, NC

Attn: Cody Edwards, Water Superintendent Subject: Sole Source Materials

Mr. Edwards,

Mueller is the sole source manufacturer of Mueller/Hersey water meters. Mueller markets its products through Water Works Inc., our authorized Distributor in North Carolina. Please note that only parts manufactured by Mueller should be used in the repair of meters and products manufactured by Mueller. If you have any questions, please do not hesitate to contact me at (704) 929-9475 or jswantek@muellerwp.com. Thank you for giving us the opportunity to be of service to you.

Sincerely,

**James Swantek** 

Territory Sales Manager – NC/VA/MD/DC

Attachment: Sole Source Meters quote (Sole Source Purchase Resolution-Mueller/Hersey Water Meters)



## Prepared for: Currituck Re: Meter Quote 300

Attn: Cody Edwards Quote #: BRE07191419

Tuesday, July 19, 2022

This quote represents our interpretation of the plans & specifications and is offered as an aid to bidding only. Customers should verify all materials & quantitles before bidding or ordering.

Special order material & other non-stock items may be non-returnable or subject to cancellation charge. They must be shipped to the customer within 30 days of receipt by our company.

Prices are effective for 30 days from this quote date for shipment 30 days after receipt of the order, except as noted below:

DIP, PVC and Wire prices are effective if: Ordered by: 08/18/2022 Shipped by: 09/17/2022 and shipped in full truck load quantities.

Our company is not responsible for delivery delays, cancellations or price increases resulting from any cause beyond our control. These include, but are not limited to: manufacturers' shortages, availability, or timeliness of transportation, materials, fuels or supplies.

This quote is not a contract to supply material or guarantee of product availability.

Print Name

Date

Signature



1420 Diggs Dr Raleigh, NC 27603 (919) 833-4114 brett.dickerson@water-workssupply.com

Prepared for:

Currituck ATTN: Cody Edwards RE: Meter Quote 300 Quotation

8.C.b

Date: 7/19/2022 Quote valid until: 8/18/2022 Prepared by: Brett Dickerson

Quote #: BRE07191419

Quantity	Description	Unit	U	nit Price	Ex	t Price
300	5/8x3/4,420,SG,ME8,IB,5'NIC	ea	\$	107.14		
	Part # VEGB213N			107.14		32,142.0
			1			
300	MiNode M Water MIU	еа	\$	76.21	\$	
	Part # MSW-NODE5-1P-05		, <u> </u>	70.21	2	22,863.0
					<u> </u>	
					·····	
					· · · · · · · · · · · · · · · · · · ·	
	Total:			\$	F	E 005 00
	Sales Tax @ 6.75%:			\$		5,005.00
	Grand Total:			\$		3,712.84
				İ >	5	8,717.84



Agenda ID Number - (ID # 3534)

**Agenda Item Title:** Resolution Authorizing the Purchase with Install of New Railing by Art Graphics N Designs, Inc. Through Sole Source Purchase Pursuant to N.C. GEN. STAT. §143-129(e)(6)

Submitted By: Leeann Walton - County Manager

Presenter of Item:

Board Action: Action

**Brief Description of Agenda Item:** 

Request for Sole Source Purchase of railing/installation.

Potential Budget Affect: Budgeted funds

Is this item regulated by plan, regulation or statute? No



## **COUNTY OF CURRITUCK**

## RESOLUTION AUTHORIZING THE PURCHASE OF STAIR HANDRAILS BY ART GRAPHICS N DESIGNS, INC. THROUGH SOLE SOURCE PURCHASE PURSUANT TO N.C. GEN. STAT. §143-129(e)(6)

WHEREAS, N.C. Gen. Stat. §143-129(e)(6) authorizes a unit of local government to purchase apparatus, supplies, materials or equipment when standardization or compatibility is an overriding consideration; and

WHEREAS, the stair handrail and accessible ramp handrail at the Historic Courthouse main entrance was replaced by Art Graphics N Designs, Inc. for the Historic Courthouse Entrance Renovations project; and

WHEREAS, Art Graphic N Designs is the only entity capable of providing the county with handrails compatible with the handrails installed for the renovation project; and

WHEREAS, the stair handrails at three (3) additional Historic Courthouse entrances require replacement; and

WHEREAS, Art N Graphics Design, Inc. is fabricating and installing the handrails at a cost of \$16,901.58; and

WHEREAS, the total cost for the Historic Courthouse stair handrail replacement is \$16,901.58.

NOW, THEREFORE, BE IT RESOLVED by the Board of Commissioners for Currituck County, North Carolina as follows:

Section 1. The County of Currituck is authorized to enter into a contract in the amount of \$16,901.58 with Art Graphics N Designs, Inc. for the sole source purchase of stair handrails at the Historic Courthouse in accordance with the sole source provision requirements set forth by N.C. Gen. Stat. \$143-129(e)(6). Further, the County Manager is authorized to execute the agreement with Art Graphics N Designs, Inc. for the acquisition apparatus, materials, and equipment acquisition described in this resolution and the proposed contract.

Section 2. This resolution shall be effective upon its adoption.

This the \_\_\_\_\_ day of \_\_\_\_\_\_ 2022.

Michael H. Payment, Chairman Board of Commissioners

ATTEST:

Leeann Walton Clerk to the Board of Commissioners

(COUNTY SEAL)

Art Graphics N Designs, Inc.

1337 Taylor Farm Road S-106 Virginia Beach, VA 23453-3169 463-9495 ofice 689-2658 fax

# **Budgetary Estimate**

Date	Estimate #	
6/4/2022	2022-14680	

#### Name / Address

County of Currituck 145 Courthouse Road 153 Courthouse Road, Ste 302 Currituck, NC 27929

			P.O. No.
Description	Qty	Cost	Total
Job to cut 38 feet from (11') from back steps (15') at side ramp		2,240.00	2,240.00
(12') at front entrance a total of 38' and core out old Newel posts. Job to fabricate 38' of 1 1/2" aluminum sch 40 Pipe rail with 1/2" solid pickets with grab		7,400.00	7,400.00
Job to measure Front, side and back		540.00	540.00
Job to install 38 ' of aluminum Sch 40 pipe rail with grab bar and		3,360.00	3,360.00
1/2" solid pickets on Front, Side and Back Materials (Powder primer), (Powder Coat top Color Southern Bronze) (Aluminum Pipe and 1/2" solid Bar) Cement) Fuel) touch		3,171.30	3,171.307
up paint and brushes a Deposit of \$ 8,450.79 due at signing to Accept this Estimate Sign Date And after completion within 15 days final payment of \$8,450.79 Due		0.00	0.00
AGND Thank's You For The Opportunity To Bid Your Project!		Subtotal	\$16,711.30
		Sales Tax (6.0%)	\$190.28
		Total	\$16,901.58

Packet Pg. 86



Agenda ID Number - (ID # 3525)

Agenda Item Title: Game Commission

Submitted By: Leeann Walton - County Manager

Presenter of Item:

Board Action: Action

Brief Description of Agenda Item:

Rescind and reappoint members to the Game Commission due to statutory requirement that designates one member must be appointed from each Commissioner district.

Louis Davis-Appointment to be rescinded (District 3, Chairman Payment).

Janet Rose Ross-To be appointed by Chairman Payment to fill the District 3 vacancy.

Commissioner Jarvis will submit a nominee to fill the District 2 seat, left vacant by appointment of Janet Rose Ross to District 3 seat.

Potential Budget Affect: N/A

Is this item regulated by plan, regulation or statute? Yes

	Nominated			Date of	
Incumbent	by	New Appointee	Nominated by	Appointment	End of Term
					1st term
Mike Cason	District 1		Bob White	6/20/2022	6/1/2024
		New member Appt-Ms. Ross			1st term
Janet Rose Ross	District 2	Will be Appointed to Dist 3	Selina Jarvis	6/20/2022	6/1/2024
					Unexp
Louis Davis	District 3	Rescind for new appointee	Mike Payment	7/18/2022	6/1/2024
					3rd term
Robert Romm	District 4		Paul Beaumont	4/4/2022	6/1/2023
					2nd term
Trevor Old	District 5		Owen Etheridge	4/4/2022	6/1/2023
					1st term
Andrew Shilling	At-Large		Kevin McCord	4/4/2022	6/1/2023
					3rd term
James Cason, Jr	At-Large		Kitty Etheridge	4/4/2022	6/1/2023

Attachment: Game Commission Appointment Form (Board Appt-Game Commission)



Agenda ID Number - (ID # 3526)

Agenda Item Title: Library Board of Trustees

Submitted By: Leeann Walton – County Manager

Presenter of Item:

Board Action: Action

Brief Description of Agenda Item:

Commissioner McCord will nominate Jeff Gardner to fill an unexpired term on the Library Board of Trustees, ending June, 2023.

Commissioner Etheridge will nominate Mike Fost for reappointment to a second, twoyear term ending June, 2024.

Potential Budget Affect: N/A

Is this item regulated by plan, regulation or statute? No

## LIBRARY BOARD OF TRUSTEES 2 Year Terms

	Nominated			Date of		
Incumbent	by	New Appointee	Nominated by	Appointment	End of Term	
Kerri Engley	District 1		Bob White	4/4/2022	3rd 6/30/2023	
Madolin Rose Kelly	District 2		Selina Jarvis	4/4/2022	3rd 6/30/2023	
Charlotte Martin	District 3		Mike Payment	4/4/2022	1st 6/30/2023	
Leigh Dix	District 4	Resigned	Paul Beaumont	11/5/2018	1st 6/30/2020	
Sandy Fost	District 5		Owen Etheridge	4/4/2022	1st 6/30/2023	
Coston Charles	At-Large	No longer wants to serve	Kevin McCord	8/19/2019	2nd 6/30/2021	
Mike Fost	At-Large	Can be reappointed	Kitty Etheridge	1/4/2021	1st 6/30/2022	
Can Be Reappointed Must be Replaced						



Agenda ID Number - (ID # 3531)

Agenda Item Title: Budget Amendments

Submitted By: Leeann Walton - County Manager

Presenter of Item:

Board Action: Action

**Brief Description of Agenda Item:** 

Line item funds transfers.

Potential Budget Affect: Please see individual amendments for net budget effects.

Is this item regulated by plan, regulation or statute? No

20230006

## **BUDGET AMENDMENT**

The Currituck County Board of Commissioners, at a meeting on the 15th day of August 2022, passed the following amendment to the budget resolution for the fiscal year ending June 30, 2023.

		Debit		C	Credit
Account Number Account Description			e Revenue or se Expense		e Revenue or se Expense
10480-545200	Records Management	\$	2,347		
10480-545201	Records Management - 2023 Grant	\$	2,000		
10480-532000	Supplies			\$	2,347
10330-449480	ROD Records Management Grant			\$	2,000
		\$	4,347	\$	4,347

**Explanation:** Register of Deeds (10480) - Increase appropriations to record State grant award of \$2,000 to the Register of Deeds office to preserve deed books.

**Net Budget Effect:** Operating Fund (10) - Increased by \$2,000.

Minute Book # \_\_\_\_\_, Page # \_\_\_\_\_

Journal # \_\_\_\_\_

20230007

## **BUDGET AMENDMENT**

The Currituck County Board of Commissioners, at a meeting on the 15th day of August 2022, passed the following amendment to the budget resolution for the fiscal year ending June 30, 2023.

		Debit		C	Credit
Account Number	Account Description		e Revenue or se Expense		e Revenue or se Expense
10441-514000	Travel	\$	3,400		
10441-514500	Training and Education	\$	4,000		
10441-590000	Capital Outlay			\$	7,400
		\$	7,400	\$	7,400

**Explanation:** Information Technology (10441) - Transfer budgeted funds for increased costs of Training for IT staff.

**Net Budget Effect:** Operating Fund (10) - No change.

Minute Book # \_\_\_\_\_\_, Page # \_\_\_\_\_

Journal # \_\_\_\_\_

20230008

## **BUDGET AMENDMENT**

The Currituck County Board of Commissioners, at a meeting on the 15th day of August 2022, passed the following amendment to the budget resolution for the fiscal year ending June 30, 2023.

		Debit		(	Credit
Account Number	Account Description	200.00.0	Decrease Revenue or Increase Expense		e Revenue or ase Expense
61818-532000	Supplies	\$	30,000		
61818-557100	Software License Fee	\$	4,500		
61818-590000	Capital Outlay			\$	34,500
		\$	34,500	\$	34,500

**Explanation:** Mainland Water (61818) - Transfer funds from capital outlay that was originally allocated at \$40,000 for a vehicle to purchase Syncta software for Cross Connection operator, annual software maintenance and supplies necessary for the cross connection program.

Net Budget Effect: Mainland Water Fund (61) - No change.

Minute Book # \_\_\_\_\_, Page # \_\_\_\_\_

Journal # \_\_\_\_\_

20230009

## **BUDGET AMENDMENT**

The Currituck County Board of Commissioners, at a meeting on the 15th day of August 2022, passed the following amendment to the budget resolution for the fiscal year ending June 30, 2023.

		Debit		Credit	
Account Number	Account Description	200000	e Revenue or se Expense		e Revenue or ase Expense
10510-532510	Supplies - GHS Grant	\$	14,916		
10510-590510	Capital Outlay - GHS Grant	\$	9,840		
10390-499900	Appropriated Fund Balance			\$	24,756
		\$	24,756	\$	24,756

**Explanation:** Sheriff (10510) - To carry-forward Governor's Highway Safety grant funds from FY 2022.

**Net Budget Effect:** Operating Fund (10) - Increased by \$24,756.

Minute Book # \_\_\_\_\_, Page # \_\_\_\_\_

Journal # \_\_\_\_\_

20230010

## **BUDGET AMENDMENT**

The Currituck County Board of Commissioners, at a meeting on the 15th day of August 2022, passed the following amendment to the budget resolution for the fiscal year ending June 30, 2023.

			Debit Decrease Revenue or Increase Expense		Credit Increase Revenue or Decrease Expense	
Account Number	Account Description					
10530-590000	Capital Outlay	\$	249,401			
10380-484001	Insurance Recovery			\$	51,066	
10390-499900	Fund Balance Appropriated			\$	198,335	
		\$	249,401	\$	249,401	

**Explanation:** Emergency Medical Services (10530) - Increase appropriations to replace the ambulance that was totaled by accident on 6/14/2022.

**Net Budget Effect:** Operating Fund (10) - Increased by \$249,401.

Minute Book # \_\_\_\_\_, Page # \_\_\_\_\_

Journal # \_\_\_\_\_



Agenda ID Number - (ID # 3532)

Agenda Item Title: Surplus Resolution-2004 Dodge Durango

Submitted By: Leeann Walton - County Manager

Presenter of Item:

Board Action: Action

**Brief Description of Agenda Item:** 

Surplus request for vehicle to be transferred to Lower Currituck Volunteer Fire Department.

**Potential Budget Affect: None** 

Is this item regulated by plan, regulation or statute? No

## RESOLUTION

**WHEREAS,** THE Board of Commissioners of the County of Currituck, North Carolina during its regularly scheduled meeting authorized the following, pursuant to G.S. 160A and 270(b) that the property listed below will be given to the Lower Currituck Volunteer Fire Department for fire training. Truck has not been in service for unknown time period.

County				
Asset Tag	Description (Year & Make/Model)	<u>Dept.</u>	Serial Number	
7113	2004 Dodge Durango		1D4HB38N24F143391	

**NOW, THEREFORE, BE IT RESOLVED,** that the Board of Commissioners of the County of Currituck approves transferring above vehicle to the Lower Currituck Volunteer Fire Department.

ADOPTED, this 15th day of August 2022.

Michael H. Payment County of Currituck, Board of Commissioners

Leeann Walton Clerk to the Board

(Seal)



Agenda ID Number - (ID # 3529)

Agenda Item Title: Personnel Policy Revisions

Submitted By: Leeann Walton - County Manager

Presenter of Item:

Board Action: Action

**Brief Description of Agenda Item:** 

Consideration of revisions to Article 6 of the County's Personnel Policy.

Potential Budget Affect: None

Is this item regulated by plan, regulation or statute? No

## **ARTICLE 6**

## **Holidays and Leave**

#### Section 601 Paid Holidays Observed

A. The North Carolina State Government Holiday Schedule as approved by the Office of State Human Resources and such others as the Board of Commissioners may designate shall be observed by County offices and shall be counted as hours worked.

All salaried employees appointed to a regular full-time established position, and all part-time employees normally scheduled to work the day on which the holiday falls, as documented on personnel action form, shall receive these days with pay.

B. Employees who wish to use leave for religious observances must request leave from their respective Department Heads. The Department Head will attempt to arrange the work scheduled so that an employee may be granted annual leave for the religious observance. Annual leave for religious observance may be denied only when granting the leave would create an undue hardship for the County.

#### Section 602 Effect of Holidays on Other Types of Paid Leave

Regular holidays that occur during a vacation, sick, or other paid leave period of any employee of the County shall not be charged as vacation, sick, or other paid leave. Holidays that occur during leave without pay will not be paid.

### Section 603 Holidays – When Work is Required

Regular full-time employees required to perform work on regularly scheduled holidays will be paid up to twenty-four (24) hours per holiday on top of their base pay for hours actually worked on a holiday. The holiday is recognized on the date of the actual holiday, rather than the observed holiday. Regular full-time employees who work less than (8) hours, or that do not work on a holiday, will be paid eight (8) hours of holiday pay. Regularly scheduled part-time employees required to perform work on a holiday will be paid a pro rata share of any (8) hour holiday. All other employees required to perform work on regularly scheduled holidays may be granted compensatory time off at the rate of one hour off for each hour worked on a holiday. Compensatory time for holiday work shall be granted within three (3) months from the date it is earned.

A holiday is defined as beginning at midnight and continuing for twenty-four (24) hours until the following midnight.

#### Section 604 Adverse Weather Conditions

County offices and departments shall remain open for the full scheduled work day unless authorization for early closing or other deviation is received from the County Manager's office. All departments and offices will be given sufficient advance notice of any authorized early closing. Employees scheduled to work during an authorized official closing or other deviation, will be given full credit for all their work hours scheduled but missed during the period covered by the authorized official closing or other deviation. Employees who leave work before an official early closing time, as well as those employees who report for work late or do not report for work at all, will be required to use earned vacation to account for this unauthorized missed time. Also, any employee who has leave time approved prior to the issuance of an authorization for early closing or other deviation, will be required to honor that approved leave time.

The authorization for early closing or other deviation issued by the County Manager's office is not applicable to those County offices and departments that perform an essential public safety function unless that office or department is specifically identified as being covered in the authorization.

ED: 01/06/2020 (REV)

#### Section 605 Annual Leave

- A. For the purpose of earning and accruing annual leave, the twelve (12) month period beginning with the first full pay period in January and ending with the pay period including December 31 is established as the leave year.
- B. Employees serving a probationary period following initial appointment shall not be permitted to take annual leave during the first six months of the probationary period unless the denial of such leave will create an unusual hardship. Any annual leave granted during this period shall have prior approval of the County Manager.
- C. Each employee normally scheduled to work at least 30 hours per week shall earn annual leave on a bi-weekly basis in accordance with the following table of total service:

Total Years of	60 hours but	80	84 hours per pay	112 hours
Service	less than 80	hours	period (Sheriff,	per pay
OCIVICC	hours	per	Jail, EMS,	period (Fire)
	nouis	•		pened (i iie)
		pay	Communications)	
		period		
	Hours Earned per Pay Period			
0-2 yrs.	.0453 per hour	3.6240	3.8052	5.0736
2-5 yrs.	.0529 per hour	4.2320	4.4436	5.9248
5-10 yrs.	.0644 per hour	5.1520	5.4096	7.2128
10-15 yrs.	.0760 per hour	6.0800	6.3840	8.5120
15-20 yrs.	.0875 per hour	7.0000	7.3500	9.8000
20 yrs. plus	.0990 per hour	7.9200	8.3160	11.0880
Maximum	240	240	240	240
Accrual Carried				
Over to				
Following Year				

- D. Annual leave may be accumulated without any applicable maximum until the final pay period that includes December 31 of each leave year. However, if the employee separates from service, payment for accumulated leave shall not exceed thirty (30) days or 240 hours. On the final pay period that includes December 31 of the leave year, any employee with more than thirty (30) days or 240 hours of accumulated leave shall have the excess accumulation converted to sick leave so that only thirty (30) days or 240 hours are carried forward to January 1 of the next leave year.
- E. Annual leave shall be taken with the prior approval of the employee's Department Head. If approved, annual leave can be taken for each hour an employee is regularly scheduled to work.

6.2

ED: 01/06/2020 (REV)

Attachment: Personnel Policy-ARTICLE 6 Proposed Changes 8.2022 (Personnel Policy Revisions-Sick Leave)

- F. Annual leave shall not be advanced under any circumstances.
- G. An employee who is separated shall be paid for annual leave accumulated to the date of separation, not to exceed a maximum of thirty (30) days or 240 hours.
- H. The estate of an employee who dies while employed by the County shall be entitled to payment for all of the accumulated vacation leave credited to the employee's account, not to exceed a maximum of thirty (30) days or 240 hours.

#### Section 606 Sick Leave

A. Each employee normally scheduled to work at least 30 hours per week shall earn sick leave on a bi-weekly basis at the rate of 0461 per hour worked not to exceed hours shown on table below. Sick leave will be cumulative for an unlimited number of days.

60 but less than 80	80 hours per pay	84 hours per pay	112 hours per pay	
	period	period	period	
Maximum Hours of Sick Leave Earned Per Pay Period				
.0461	3.6880	3.8724	5.1632	

- B. To the extent that employees have accrued sick leave, they may be granted sick leave for absence for each hour regularly scheduled to work due to the following:
  - 1. Sickness or bodily injury that prevents the employee from performing the regular duties of the job.
  - 2. Medical or dental appointments.
  - The actual period of disability caused by or contributed to by pregnancy, miscarriage, childbirth, and recovery therefrom. A doctor's certificate is required to verify the employee's period of temporary disability for these reasons.
  - 4. Exposure to a contagious disease when continuing work might jeopardize the health of others.
  - 5. Death in the employee's immediate family as defined in Article 1 Section 604, not to exceed three (3) days for any one occurrence. Additional leave

ED: 01/06/2020 (REV)

time, under exceptional circumstances, may be authorized by the Department Head.

- 6. Sick leave may also be requested for illness of a member of the employee's immediate family. For the purpose of leave policies, immediate family is defined as spouse, parent, sibling, son, daughter, grandparent and grandchild. Also included are the step, half and in-law relationships as appropriate based on the above listing.
- C. Except in cases of emergency, Employees must notify their immediate supervisor of all requests for sick leave before the leave is taken, or an employee must call the immediate supervisor at or prior to their schedule starting time for that day. Sick leave may only be taken with the approval of the immediate supervisor.
- D. The employee's Department Head or the County Manager may require a statement from the physician, or other acceptable proof, that the employee was unable to report for work as a condition of approving sick leave. At the expiration of an authorized sick leave period of 90 days or more, the employee's Department Head or County Manager may require a fitness-forduty examination at the County's expense, to determine whether the employee is able to resume normal duties.
- E. Unused sick leave is allowed as creditable service at the time of retirement to employees who are members of the North Carolina Local Government Employee's Retirement System. One month of credit is allowed for each twenty (20) days of unused sick leave when an employee retires, and an additional month is credited for any part of twenty (20) days unused sick leave left over.
- F. Employee must notify County of any unused sick leave earned from another North Carolina governmental agency. The total number of days accepted as transferred will be added to the record after completion of the six months probationary period. Verification of accumulated sick leave must be received in writing from the previous employer.
- <u>G.</u> Employees who retire or resign with the County shall lose all sick leave credits. No employee shall not be paid for any accrued sick leave if the employee leaves employment for any reason. A former employee reinstated by the County within five (5) years from the date of separation shall be credited with the balance of sick leave at the time of separation, except when the employee retired under the North Carolina Retirement System and the sick leave was credited towards service time for the purposes of retirement.
- G.H. An employee who resigns from the County and becomes employed by the state of North Carolina or a local government participating in the North Carolina Local Government Employees' Retirement System within one (1)

ED: 01/06/2020 (REV)

Formatted: Font: (Default) Courier, Bold

year, may request to have their sick leave balance transferred to the employing agency. Once transferred, the sick leave balance will return to zero.

#### Section 607 Leave without Pay

- A. Leave without pay may be granted for up to six (6) months by the County Manager upon recommendation of the Department Head. Upon returning to duty after being on leave without pay, the employee shall be guaranteed a position of the same classification and pay. Failure to report for duty at the expiration of the leave without pay period, unless an extension has been granted, shall be considered a resignation.
- B. Vacation, holiday and sick leave credits will not be accrued during leave without pay. Longevity eligibility date will be extended by the same length of days (partial days shall revert to whole days) the employee was on leave without pay. Individual hospitalization and dental insurance provided for the employee by the employer during regular pay will not be provided as employer expense benefits during leave without pay, unless the employee is on FMLA leave or on the payroll a minimum of half the working days during the calendar month. The employee, however, may continue to be eligible for any benefit(s) under the County's group plans, subject to regulations adopted by the Board of Commissioners and the respective group carriers.
- C. The employee must apply in writing to the Department Head for leave without pay. The employee is obligated to return to work within or at the end of the time granted. Requests for leaves of absence without pay will be submitted to the County Manager as far in advance as possible.

#### Section 608 Shared Leave

A. Voluntary Shared Leave Program – There are occurrences brought about by serious and prolonged medical conditions that cause employees to exhaust all available leave and therefore be placed on leave-without-pay. It is recognized that such employees forced to go on leave-without-pay could be without income at the most critical point in their work life. It is also recognized that fellow employees may wish to voluntarily donate some of their vacation leave so as to provide assistance to a fellow County employee. This policy would provide an opportunity for employees to assist another affected by a serious medical condition that requires absence from duty for a period of time resulting in possible loss of income due to lack of accumulated leave. Vacation

ED: 01/06/2020 (REV)

8.F.3.a

leave may also be donated to an employee for the serious medical condition of that employee's spouse, parent or child.

This policy and program will provide the opportunity for one employee to help another on a one-to-one, personal basis. It does not permit "banking" of leave.

In those cases of a medical condition an employee may apply for or be nominated to become a recipient of leave transferred from the vacation leave account of another employee. For purposes of this policy, medical condition means medical condition of an employee, <u>or their immediate family member</u>, that is likely to require an employee's absence from duty for a prolonged period of time and to result in a substantial loss of income to the employee due to limited leave in the employee's leave account. The intent of this policy is to allow one employee to assist another in

case of a crisis involving a serious or prolonged medical condition. It is not the intent of this policy to apply to incidental, normal, short-term medical conditions. The use of vacation on a shared basis for any purpose other than specified in this policy is prohibited. Sick leave may not be used in the voluntary shared leave program. An employee who has a medical condition and who receives benefits from the Disability Income Plan is not eligible to participate in the shared leave program.

Participation in this program is limited to 1,040 hours, either continuously or, if for the same condition on a recurring basis. However, management may grant employee continuation in the program, month by month for a maximum of 2,080 hours, if management would have otherwise granted leave-without-pay.

- B. Administration When implemented, this program shall be administered under the following conditions:
  - 1. Qualifying to Participate and Application Process:
  - 2. Employee must be in permanent, probationary, or trainee appointment status and must apply for Shared Leave:
    - a. By letter of application to the County Manager, a recipient shall apply, or be nominated by a fellow employee to participate in the program.
    - b. Application for participation would include name, social security number, job title, description of the medical condition and estimated length of time needed to participate in the program.
    - c. Prior to making the employee's status public for purpose of receiving shared leave, the employee must sign a release to allow the status to be known.

6.2

ED: 01/06/2020 (REV)

**Commented [MF1]:** This has been added to match the on our shared leave form.

- d. The County Manager shall review the merits of the request and approve or disapprove. The County Manager may choose to delegate the responsibility for reviewing the validity of requests to the Human Resources Department for this purpose.
- e. Establishment of a leave "bank" for use by unnamed employees is expressly prohibited.
- 3. Participation Requirements: A County employee may contribute only vacation leave to another County employee.
- 4. Recipient Guidelines
  - a. A prospective recipient may make application for voluntary shared leave at such time as medical evidence is available to support the need for leave beyond the employee's available accumulated leave.
  - b. Participation in this program is limited to 1,040 hours, either continuously or, if for the same condition, on a recurring basis. However, management may grant employee continuation in the program, month by month for a maximum of 2,080 hours, if management would have otherwise granted leave without pay.
  - c. Subject to the maximum of 1,040 hours, the number of hours of leave an employee can receive is equal to the projected recovery or treatment period, less the employee's combined vacation and sick leave balance as of the beginning of the recovery or treatment period. The employee must exhaust all available leave before using donated leave.
  - d. Leave donated to a recipient's leave account is exempt from the maximum accumulation carry over restrictions at calendar year end.
  - e. At the expiration of the medical condition, as determined by the County, any unused leave in the recipient's donated leave account shall be treated as follows:

The vacation and sick leave account shall not exceed a combined total of 40 hours. Any additional unused donated leave will be returned to the donor(s) on a pro rata basis and credited to the leave account from which it was donated. Fractions of one hour shall not be returned to an individual donor.

If a recipient separates from the County, participation in the program ends. Donated leave shall be returned to donor(s)on a pro rata basis.

5. Donor Guidelines

ED: 01/06/2020 (REV)

6.2

- a. County employees may choose to contribute only vacation or sick leave to another employee with the County. The minimum amount to be donated is four hours.
- b. The maximum amount of vacation-leave allowed to be donated by one individual is to be no more than the amount of the individual's annual accrual rate. However, the amount donated is not to reduce the donor's vacation<u>or sick</u> leave balance below one-half of the annual vacation <u>or</u> <u>sick</u> leave accrual rate:

**Example 1** – Employee with 5 but less than 10 years of County service earns 133.95 hours annually. Employee may contribute four or more hours but may not reduce vacation balance below 66.98 hours.

**Example 2** – Employee with more than 20 or more years of County service earns 205.92 hours annually. Employee may contribute four or more hours but may not reduce vacation leave balance below 102.96 hours.

C. Leave Accounting Procedures

To facilitate the administration of the program, the County may establish a specific time period during which leave can be donated.

The County shall establish a system of leave accountability which will accurately record leave donations and recipients use. Such accounts shall provide a clear and accurate record for financial and management audit purposes.

Withdrawals from recipient's leave account will be charged to the recipient's account according to usual leave policies.

Leave transferred under this program will be available for use on a current basis or may be retroactive for up to 30 calendar days to substitute for leave without pay

Each approved medical condition shall stand alone and donated leave not used for each approved incident shall be returned to the donor(s). Employees who donate "excess" leave (any amount above 240 maximum allowable carryover) at the end of December may not have it returned and converted to sick leave.

Attachment: Personnel Policy-ARTICLE 6 Proposed Changes 8.2022 (Personnel Policy Revisions-Sick Leave)

ED: 01/06/2020 (REV)

#### Section 609 Military Leave

- A. An employee who is a member of the National Guard or Armed Forces Reserve will be allowed eighty hours (80) of military training leave with pay annually and will be entitled to receive regular compensation in addition to the compensation received from the U.S. Armed Forces while on military leave. If such military duty is required beyond this period of eighty hours (80), the employee shall be eligible to take accumulated personal leave or be placed on military leave-without-pay status or reschedule the work hours at the option of the employee.
- B. While on military leave with partial or full pay the employee's leave credits and other benefits shall continue to accrue as if the employee remained with the County during this period. Employees who are guardsmen and reservists have all job rights specified in the Veterans Readjustment Assistance Act and USERRA. While on military leave without pay, the employee's benefits (such as vacation, etc.) do not accrue but when the service member returns to work, he or she would be entitled to the accrual schedule that would apply if he or she had been continuously employed during military service.
- C. The County may request that the employee provide copies of official orders or other appropriate documentation for all periods of active-duty training. The employee may also be asked to provide a memorandum from the Unit Commander for periods of inactive duty training (weekend duty).
- D. Employees who are called to active duty or returning from active duty will have the rights provided for under the Uniformed Services Employment and Re-employment Rights Act of 1994. More information can be found at the following link: <a href="http://webapps.doi.gov/elaws/vets/userra/userra.asp">http://webapps.doi.gov/elaws/vets/userra/userra.asp</a>.

#### Section 610 Court Leave

County employee called for jury duty or as a job-related court witness for the Federal or State government, or a subdivision thereof, is entitled to a leave with pay for the period of absence required. Leave is granted for the period of time an employee is required to be in court. Employee shall be required to provide documentation from the court verifying attendance. When the court releases an employee with instructions to report back at a later time, the employee is expected to return to the regular work schedule for that day. The employee is entitled to regular compensation, plus fees received for jury duty.

Employees shall take vacation or unpaid leave for court appearances that are not 6.2

jury duty or for court appearances that are not required by the job for the period of absence required.

#### Section 611 Educational Leave with Pay

Leave of absence at full or partial pay for a period not to exceed sixty (60) working days may be granted, upon the recommendation of the Department Head and with the approval of the County Manager, to take courses of study that will better equip the employee to perform the respective job duties for the County. A leave of absence at full or partial pay for a period not to exceed nine (9) months may be granted for the same purpose, but only upon the recommendation of the Department Head and the County Manager with the approval of the Board of Commissioners. An employee on educational leave with full pay shall continue to earn leave credits and any others benefits to which County employees are entitled.

#### Section 612 Family and Medical Leave

- A. Family and Medical Leave Act: In general, Currituck County provides an eligible employee up to 12 workweeks of job-protected, unpaid leave (or to substitute appropriate earned or accrued leave) within any 12-month period for:
  - Birth or adoption of a child. (An employee must conclude leave for the birth or placement of a child or adoption or foster care within 12 months after the event). Leave may begin prior to birth or placement, as circumstances dictate. To provide physical or psychological care for child, spouse, or parent with a serious health condition. A child, for purposes of FMLA leave is either under the age of 18 or is over the age of 18 but incapable of self-care due to a physical or mental disability that substantially limits one or more major life functions.
  - 2. To care for the employee's own serious health condition that makes the employee unable to perform the functions of the employee's job or
  - 3. For qualifying military exigencies arising from the fact that the employee's spouse, son or daughter or parent is on active duty or has been notified of an impending call to active duty as a member of the Armed Forces (including the National Guard or Reserves) in support of a contingency operation as defined in Section 101(a)(13) of Title 10, US Code. The entitlements differ for this category and are outlined in Section 612 M.

- 4. Military caregiver leave as described below in paragraphs #Q and #R.
- B. Eligibility and Entitlement for Family and Medical Leave: Employees must have worked for the County a minimum of one year and this need not be consecutive and have worked for at least 1,250 hours or more during the 12 months prior to requesting leave. The County has designated entitlement for FMLA leave shall be determined using a "12-month period measured forward from the date any employee's first use of FMLA leave."
- C. Qualifying for Leave for the Employee's Own Serious Health Condition: The employee must have a serious health condition that involves:
  - 1. Inpatient care in a medical-care facility, including any period of incapacity or inability to work or perform other regular daily activities or subsequent treatment in connection with such inpatient care or,
  - 2. Continuing treatment by a healthcare provider which includes
    - a. a period of incapacity lasting more than three full consecutive calendar days and any treatment relating to this condition that includes treatment two or more times by a healthcare provider (in-person visits beginning within 7 days and concluding within 30 days of the first day of incapacity) or one treatment by a healthcare provider with a continuing regimen of treatment such as prescription medication or physical therapy,
    - b. periods of incapacity related to pregnancy or for prenatal care,
    - c. periods of incapacity or treatment for a chronic condition which continues over an extended period of time that requires visits at least twice per year to a healthcare provider (employees should provide documentation related to these visits to Human Resources),
    - d. periods of incapacity that are permanent or long-term due to a condition for which treatment is not effective but is under the supervision of a healthcare provider,
    - absences to receive multiple treatments for restorative surgery or for a condition that may result in a period of incapacity of more than three days if not treated.
- D. Employer Notification: In cases in which the need for leave is foreseeable, the employee is required to provide at least thirty days' notice before the date leave is to begin. When circumstances prevent such notice, the employee must provide notice as soon as practicable. It is the responsibility of the Department Head to forward employee requests for Family Medical Leave to the Human Resources Director who will determine eligibility for coverage under this policy. A personnel action form placing the employee on Family Medical Leave and 6.2

supporting documents must be forwarded to the Human Resources Office as soon as possible so that appropriate personnel and payroll adjustments can be made.

E. Certification: Certification of the need for leave to care for the employee's illness or injury or that of a family member is required. Certification is also required for qualifying exigency and military caregiver leave. The employee must complete required FMLA requests and provide requested information as required by the Human Resources department within 15 calendar days from the date of their request for leave. Such verification is to include the date on which the serious health condition began; the probable duration of the condition; the appropriate medical facts know by the health care provider regarding the condition; and if the request is for a family member, a statement that the employee is needed to provide care. The applicable Certification of Health Care Provider forms are located in the Human Resources Department.

If no certification is provided, based on the information at hand, the County may not designate leave as qualifying as FMLA leave. If the County designates leave as qualifying as FMLA leave, the employee will be provided with a written notification of such designation.

Human Resources Department reserves the right to contact the employee's health care provider to verify the authenticity of any certification that is received.

- F. Medical Dispute Resolution: If there is a dispute about the medical opinion provided by the employee's physician, in support of a request for leave for a serious health condition of the employee or the employee's family member, the County may require a second opinion by a physician of the County's choice, at the county's expense. If a third opinion is necessary, a third physician may be selected. The third physician must be agreed upon by both the employee and the County. The third opinion is final and binding upon both parties. The costs of the second and third opinions, if any, are borne by the County.
- G. Leave Provisions: Employees must first use and exhaust any accrued paid leave time before taking unpaid family and/or medical leave. Sick leave will be used first and then vacation leave until all leave is exhausted. Vacation and sick leave credits will not be accrued, nor will the employee receive paid holidays during family and/or medical leave without pay. If the employee has available compensatory time this will be exhausted before any other type of paid leave can be used. Any combination of family and medical leave within the 12 month period may not exceed this maximum limit. In the case of military caregiver leave, more than 12 weeks in a single 12 month period may be available. If the initial period of approved absence proves insufficient, consideration may be given to a request for an extension.

- H. Leave Provisions for Spouses Both Working for the County: If leave is taken for adoption or birth of a healthy child, the maximum combined leave for both spouses is 12 weeks. If leave is taken for a serious medical condition of employee, spouse parent or child the maximum combined leave for both spouses is 12 weeks. If leave is taken for the care of a sick or injured covered service member the maximum combined leave for both spouses is 26 weeks.
- Employee Benefits: Both the County and the employee will continue to pay their customary portions of the monthly premiums during FMLA leave. If the employee chooses not to return from leave, under certain circumstances, the employee may be required to repay the County's portion of the premium payment as provided by statute.

If the FMLA leave is unpaid, service and paid leave earnings cease (401K Match, retirement, vacation and sick leave accrual, etc.).

- J. Intermittent or Reduced Leave: There are cases when leave is needed intermittently or on a reduced-time schedule due to a serious health condition of the employee or a member of the employee's family. Intermittent or reduced schedule leave is also available for qualifying exigency and military caregiver leave. If the employee requests intermittent leave or leave on a reduced-time schedule for planned medical treatment, the County Manager may transfer the employee temporarily to another position of equal pay and benefits for which the employee is qualified. Such transfer is to be made for the purpose of accommodating the recurring periods of leave. The employee must make a reasonable effort to schedule the treatment so as not to disrupt unduly the County's operations.
- K. Return to Work: An employee returning from medical leave must submit a health care provider's verification of the employee's fitness to return to work. Failure to provide a medical certificate of fitness for duty may result in a denial of job reinstatement until medical certificate release is provided and approved by the Human Resources Department.
- L. So that an employee's return to work can be properly scheduled, an employee on family and/or medical leave is requested to provide the County with at least two (2) weeks advance notice of the date the employee intends to return to work. When a family and/or medical leave ends, the employee will be reinstated to the same position, if it is available, or to an equivalent or virtually identical position, i.e. with same benefits, pay, and other terms and conditions of employment, for which the employee is gualified.
- M. The employee may be required to report to the immediate supervisor at regular intervals regarding the status of the condition that prompted the requested leave.

ED: 01/06/2020 (REV)

6.2

- N. If, at the expiration of the family and/or medical leave without pay period, an employee fails to report for duty, and no extension of the leave without pay has been granted, then the failure to report is deemed a resignation.
- O. Periods of paid leave and periods of leave without pay count towards the FMLA 12 week entitlement. This includes Workers' Compensation leave and shared leave and will run concurrently.
- P. Job Restoration: Most employees granted leave will be returned to the same position held prior to the FMLA leave or one that is equivalent in pay, benefits, and other terms and conditions of employment. Certain highly compensated salaried employees (key employees) are eligible for leave, but are not guaranteed restoration to their position if they choose to take leave.
- Q. Military Caregiver Leave: THE FMLA Act provides an eligible employee with up to 26 weeks of unpaid leave within a "single 12 month period" to care for the serious injury or illness or a spouse, child, parent or next of kin who is a member of the Armed Forces, including National Guard or Reserves. Military caregiver leave also allows an eligible employee who is the spouse, son, daughter, parent, or "next of kin" of a covered veteran with a serious injury or illness to take up to a total of 26 workweeks of unpaid leave during a "single 12-month period" to provide care for the veteran.

A veteran who is undergoing medical treatment, recuperation, or therapy for a serious injury or illness is a covered veteran if he or she: was a member of the Armed Forces (including a member of the National Guard or Reserves); was discharged or released under conditions other than dishonorable; and was discharged within the five-year period before the eligible employee first takes FMLA military caregiver leave to care for him or her.

- R. A serious injury or illness is defined as an injury or illness that the serve member incurred in the line of duty, while on active duty, that renders them medically unfit to perform the duties of their office, grade, rank or rating. The "single 12 month period" for Military Caregiver Leave begins on the first day the employee takes leave for this reason and ends 12 months later. Documentation and certification requirements can be found at the following links: https://www.dol.gov/whd/regs/compliance/whdfs28mb.pdf and https://www.dol.gov/whd/regs/compliance/whdfs28ma.pdf.
- S. Qualifying Military Exigencies include but are not limited to short notice deployment (seven or less days of notice prior to deployment, military events and related activities, making financial and legal arrangements, post-deployment activities, any other event that the employee and County agree is a qualifying military exigency.
- T. Grievance Procedure: It is the policy of Currituck County not to discharge or discriminate against any employee exercising his/her rights under the FMLA.

6.2

Any employee who feels he/she has been treated unfairly should follow the Problem Resolution and Grievance Procedure as outlined in Article 10.

#### Section 613 Leave for Parent Involvement in School

In accordance with North Carolina General Statute 95-28.3, Currituck County allows the use of up to four (4) hours of vacation or compensatory leave per year to all employees who are a parent, guardian, or person standing in loco parentis of a school aged child so that the employee may attend or otherwise be involved at that child's school. However, any leave granted for such reasons is subject to the following conditions:

- A. The leave must be at a mutually agreed upon time between the employee and the Department Head.
- B. The employee must notify the immediate supervisor with a written request for the leave at least forty-eight hours before time desired for the leave.
- C. The supervisor or Department Head may require written verification from the child's school that the employee attended or was otherwise involved at that school during the time of the leave.

#### Section 614 Employee Service on Boards and Commissions

An employee serving as the County's representative on any State, Local or other boards, commissions and councils shall not be compensated for their services in addition to their regular salary. An employee serving as the County's representative on any State, Local or other boards, commissions and councils shall be reimbursed for subsistence and travel expenses allowed to County employees and for the actual amount expended for convention or meeting registration fees as shown by receipt.



Currituck County Agenda Item Summary Sheet

Agenda ID Number - (ID # 3530)

Agenda Item Title: Public Works Department-Custodian Position

Submitted By: Leeann Walton – County Manager

Presenter of Item:

Board Action: Action

Brief Description of Agenda Item:

Consideration of a full-time custodian position in the Public Works Department for cleaning of Moyock and Barco library facilities. The position would substantially reduce the need for subcontracted cleaning services. The County will save over \$50,000 in costs when compared with quoted rates for outside services.

Potential Budget Affect: Net savings

Is this item regulated by plan, regulation or statute? No

Manager Recommendation:



Currituck County Agenda Item Summary Sheet

Agenda ID Number - (ID # 3536)

Agenda Item Title: Job Descriptions-Travel & Tourism Positions

Submitted By: Leeann Walton - County Manager

Presenter of Item:

Board Action: Action

**Brief Description of Agenda Item:** 

Revised job descriptions for reorganization of Tourism Department, approved during the annual County budgeting process.

Potential Budget Affect: Budgeted

Is this item regulated by plan, regulation or statute? No

Manager Recommendation:



#### CURRITUCK COUNTY JOB DESCRIPTION

#### JOB TITLE: Video Production Specialist DIRECTOR OF PHOTOGRAPHY

#### **GENERAL STATEMENT OF JOB**

Under general direction and limited supervision, plans and facilitates studio and field-based video production work, including the planning, filming, editing, sound mixing, graphic design and compression output and distribution of a wide range of products, and performs. <u>Other\_other</u> related duties as assigned. Reports to Tourism Director.

#### SPECIFIC DUTIES AND RESPONSIBILITIES

#### CoordinatesCreative Visioning

In partnership with the Marketing Communications Director and Creative Director, plans all stages of video production: interacting with the public, campaigns for tourism destination promotion, including, but not limited to:

- Commercial television and digital campaigns
- Youtube series
- o Roku series
- Event recaps and event promotions
- Website and Social videos
- Museum videos to enhance visitor experience

#### Pre-Production

- Script Writing
- Storyboarding
- Location scouting and location planning
- o Equipment selection including cameras, lights, etc. (specific for each shoot)
- o Planning talent needs
- Hiring talent

#### Production

- Directing talent and production staff
- ▲<u>Location</u> set-up, scripting, storyboarding, scheduling, shooting, directing, developing
   graphics, editing and follow-up.
- Develops a thorough understanding of the Currituck Outer Banks brand and how the brand rolates to video output.
- incorporates the Currituck Outer Banks brand through imagery and scripting.
- Possesses knowledge of the use and operation of video and audio equipment needed for video production.
- Produces a variety of video products for broadcasting, compression output, webcasting, video streaming, and digital distribution.
- Provides limited troubleshooting and maintenance of field production equipment.

#### Formatted: Font: Bold, Underline

**Formatted:** Indent: Left: 0.75", Bulleted + Leve Aligned at: 1" + Indent at: 1.25"

•	Plans and performs video post-production tasks which includes reviewing footage, making editorial decisions, video transcoding, rough cuts, audio adjustment, color correction, and final		
	editing using Adobe Premiere.		
•	Utilizes computer graphics and special effects for video post-production in accordance with the overall production concepts.		
	Compresses video projects for output.		
	Compresses video projects for output. Captures recorded video using software and encode media as appropriate.		
	Creates video products available in a variety of formats including DVDs or streaming media		
	files.		E
	<u>Publishes, organizes, and Lighting</u>		÷Ë
	o Camera operation		on
•	Post Production		Descriptions-Tourism) 
	o Editing		tior
	o Coloration		ġ
	o Manages organization and storage of project files on server and online digital asset		บ
	manager		<u> </u>
	Organizes, optimizes and posts media on third party websites such as YouTube, Roku,	Formatted: Indent: Left: 0.75", Bulleted + Leve	ă
	Facebook, Twitter, and other social media platforms- and channels	Aligned at: 1" + Indent at: 1.25"	<u> </u>
	Outhermore Management and	Formatted: Font: 10 pt	doL)
•	Software Knowledge		
	o Adobe Premiere (Or similar video editing software)		5
	o Adobe Photoshop		5
	<ul> <li>Adobe Illustrator</li> </ul>		1
	<ul> <li>Adobe Lightroom</li> <li>Additional Exercises in Addition Effects in a plane</li> </ul>		8
	<u>Additional Experience in Adobe After Effects is a plus</u> <u>Microsoft Office products</u>		2
	o Microsoft Office products		ap
•	Camera Operation	Formatted: Not Expanded by / Condensed by	of Photography 8.1.2022
	o Ability to film/video/photograph using modern cinema/dslr/mirrorless cameras	Formatted: Not Expanded by / Condensed by	đ –
	o Audio capture techniques	Formatted: Not Expanded by / Condensed by	<b>F</b> _
	<ul> <li><u>Staging Shots</u></li> <li>Drone video filming and photography</li> </ul>	Formatted: Not Expanded by / Condensed by	•
	<ul> <li>Operates and maintains a variety of digital video cameras and video editing equipment.</li> </ul>	Formatted: Not Expanded by / Condensed by	Director
•	Works with talent to be comfortable in front of the Limited maintenance, repair and	Formatted: Not Expanded by / Condensed by	_ ອີ
	troubleshooting of camera. • Performs basic repairs on video/photo equipment.	· · · · · · · · · · · · · · · · · · ·	i,
•	■ <u>o_reconstructures</u> basic repairs on videopriced equipment.           Researches solutions and makes technical decisions.	Formatted: Indent: Left: 0.75", Bulleted + Level Aligned at: 1" + Indent at: 1.25"	
•	Additional Duties	Formatted: Not Expanded by / Condensed by	Jer _
	<u>o Manages and directs internal and outside media contributors and contractors</u>	Formatted: Indent: Left: 0.75", Bulleted + Leve Aligned at: 1" + Indent at: 1.25"	Attachment:
	<ul> <li><u>Photography for print and digital media</u></li> <li>Edits and color corrects photography</li> </ul>	Formatted: Font: Arial	
	o Manages organization and storage of photography on server and online digital asset	Formatted: Font: Arial, No underline	◄ _
	<ul> <li>manager</li> <li>Works with staff as a media liaison with outside media companies including, but not limited</li> </ul>	Formatted: Font: Arial	
	to, news and television networks	<u></u>	_
	Meets deadlines and manages multiple priorities:	Formatted: Normal, Indent: Left: 0.75", Right: Bulleted + Level: 1 + Aligned at: 1" + Indent at Tab stops: -0.5", Left	",
	2	100 300ps0.5 , Leit	_

2

Researches and remains current on the developments and applications of state-of-the art video production technology.

#### ADDITIONAL JOB FUNCTIONS

Performs duties as assigned by the Tourism Director, County Manager or his designees during a State of Emergency or other disaster, and performs other related work as required or assigned.

#### MINIMUM TRAINING AND EXPERIENCE

Prefer a Bachelor's Degree in telecommunication or video production or anyBA, BFA or MA in telecommunications, videography/cinematography or photography or 5-10 years equivalent combination of education, experience and/or training which demonstrates the ability to perform the duties and responsibilities as described.

Progressively responsible experience in a professional video editing/producing environment demonstrating competence in all areas of video production.

Experience in directing and managing staff and outside contractors

#### SPECIAL REQUIREMENTS

Possession of a valid North Carolina driver's license. <u>Possession of a Part 107 Drone License</u>

#### KNOWLEDGE, SKILLS AND ABILITIES

- Knowledge of the principles, methods, and theory of media communication, professional video production procedures including practices, techniques, and terminology;
- Knowledge of the cinematography principles of analog and digital video capture
- Understanding of current video/photo formats, codecs, project-based file management, and Adobe Creative Suite video editing software;
- Knowledge of the proper handling and troubleshooting of video production and post-production equipment and safety practices related to video production.
- Considerable knowledge of the individual programs within the Adobe Creative Suite as well as Microsoft Office applications (Word, Excel, PowerPoint, etc.).
- Knowledge of general management and business organization principles and practices.
- Knowledge of graphic file formats and production tools.
- Ability to exercise considerable independent judgment and discretion in establishing, applying
   and interpreting policies and procedures.
- Ability to effectively express ideas orally and in writing-
- Ability to exercise tact and courtesy when in contact the general public-
- Ability to establish and maintain effective working relationships as necessitated by work
   assignments
- assignments-
- Skill in the operation of computers and other standard office equipment-
- Skill in planning, organization, and decision making.

#### MINIMUM QUALIFICATIONS OR STANDARDS REQUIRED TO PERFORM ESSENTIAL JOB FUNCTIONS

Physical Requirements: Must be physically able to operate a variety of machinery and equipment, including computers, typewriters, copiers, calculators, facsimile machines, cameras, etc. Must be physically able to operate a motor vehicle. Requires the ability to exert up to 50 pounds of force occasionally, and/or

3

Formatted: Centered
Formatted: Font: Arial
Formatted: Font: Arial
Formatted: Font: Arial

Formatted: Indent: Left: 0.51", No bullets or numbering up to 30 pounds of force frequently, and/or a negligible amount of force constantly to move objects. Physical demand requirements are in excess of those for sedentary work. Light Work usually requires walking or standing to a significant degree. However, if the use of arm and/or leg controls requires exertion of forces greater than that for Sedentary Work and the worker sits most of the time, the job is rated for Light Work.

**Data Conception:** Requires the ability to compare and/or judge the readily observable, functional, structural or composite characteristics (whether similar or divergent from obvious standards) of data, people or things.

Interpersonal Communication: Requires the ability to speak and/or signal people to convey or exchange information. Includes giving instructions, assignments or directions to clients and supporting personnel.

Language Ability: Requires the ability to read a variety of reports and correspondence. Requires the ability to prepare a variety of correspondence, reports, forms, budgets, studies, projects, etc., using prescribed formats and conforming to all rules of punctuation, grammar, diction, and style. Requires the ability to speak before groups of people with poise, voice control and confidence.

Intelligence: Requires the ability to apply principles of logical or scientific thinking to define problems, collect data, establish facts, and draw valid conclusions; to interpret an extensive variety of technical instructions in mathematical or diagrammatic form; and to deal with several abstract and concrete variables.

<u>Verbal Aptitude:</u> Requires the ability to record and deliver information, to explain procedures, to follow oral and written instructions. Must be able to communicate effectively and efficiently in a variety of technical or professional languages including computer and audio/visual terminology.

Numerical Aptitude: Requires the ability to utilize mathematical formulas; to add and subtract; multiply and divide; calculate decimals and percentages; interpret graphs.

Form/Spatial Aptitude: Requires the ability to inspect items for proper length, width and shape.

<u>Motor Coordination:</u> Requires the ability to coordinate hands and eyes rapidly and accurately in using office equipment.

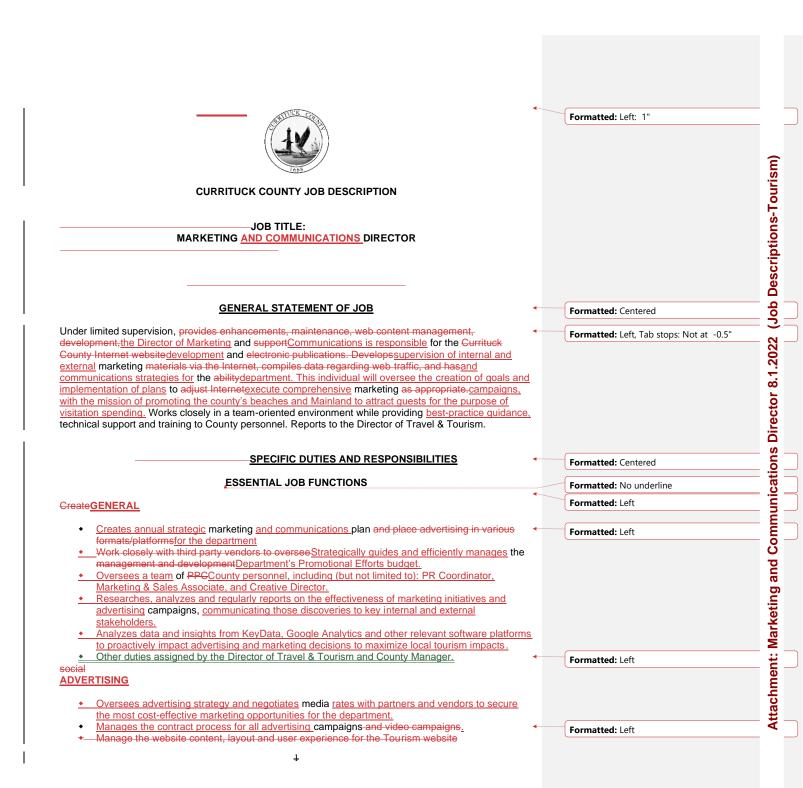
<u>Manual Dexterity:</u> Requires the ability to handle a variety of items, such as keyboards, control knobs, toggle switches, levers, etc. Must have minimal levels of eye/hand/foot coordination.

Color Discrimination: Requires the ability to differentiate between colors and shades of color.

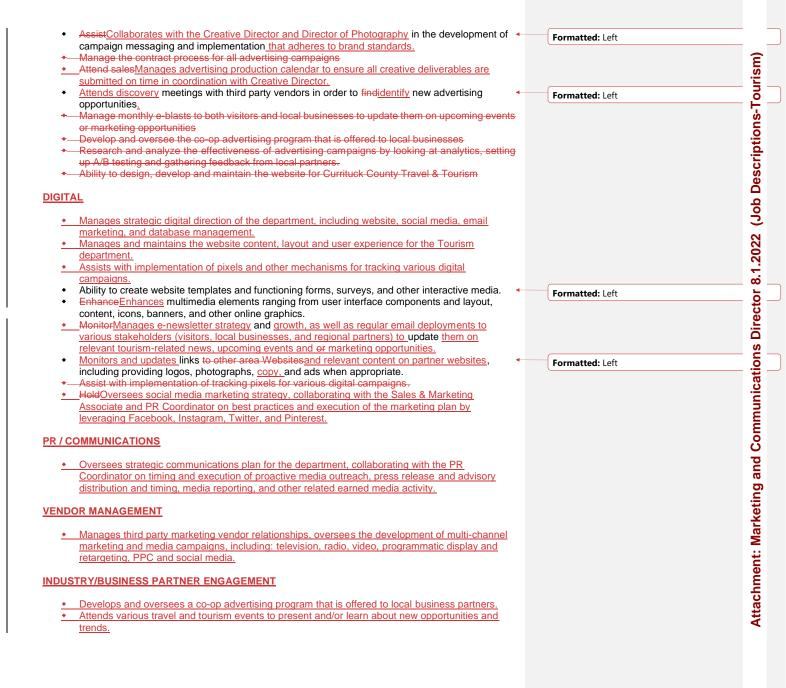
Interpersonal Temperament: Requires the ability to deal with people beyond giving and receiving instructions. Must be adaptable to performing under stress and when confronted with persons acting under stress.

**Physical Communication:** Requires the ability to talk and hear: (Talking: expressing or exchanging ideas by means of spoken words. Hearing: perceiving nature of sounds by ear.) Must be able to communicate via telephone.

ED: 08/17/2020 (REV 21/2017 (BOC)



Packet Pg. 122



Schedules quarterly meetings with strategic Currituck business partners to build relationships, collaborate on opportunities, share marketing information and best practices, and identify potential issues.

#### ADMINISTRATIVE

- Holds bi-weekly meetings as the head of the Marketing and Communications Team, to discuss ongoing projects and strategize future opportunities.
- Administer the operation and ongoing maintenance of the Travel & Tourism Department's computer software and assist IT with hardware operations.
- Create PowerPointCreates presentations & slides and informational documents for trade shows, meetings, and presentations.
- Analyze data and statistic from KeyData and other relevant software to proactively run advertising campaigns to push bookings for less active weeks.
- Manage advertising production calendar to ensure print and digital ads are sent on time in coordination with Creative Director
- Attend various Tourism events to present and/or learn about new trends
- Negotiate advertising rates with vendors to find the best deals for the department.
- Other duties assigned by the Director of Travel & Tourism and County Manager.

#### ADDITIONAL JOB FUNCTIONS

Performs duties as assigned during a State of Emergencyby the Tourism Director, County Manager or other disaster/crisis

Performshis designees and performs other related work as required or assigned.

#### MINIMUM TRAINING AND EXPERIENCE

Bachelor's degree in marketing/business or other related field with experience in computer technology and internet marketing is preferred and two or more years experience in website design/web content management. Solid knowledge of Jav, JavaScript, VBSript, ASP and HTML, as well as computer applications. -Also required:

- Extensive knowledge of graphic file formats and production tools.
- Extensive knowledge of Internet advertising and web optimization.
- Experience in document conversion (Word, PowerPoint) into HTML.
- Knowledge of Microsoft Office applications (Word, Excel, Access, PowerPoint), Adobe products (Photoshop, Illustrator, InDesign), and WordPress
- Knowledge of the tourism industry/county government is preferred, but not required.

#### SPECIAL REQUIREMENTREQUIREMENTS

Possession of a valid North Carolina driver's license.

#### MINIMUM QUALIFICATIONS OR STANDARDS REQUIRED TO PERFORM ESSENTIAL JOB FUNCTIONS

Physical Requirements: Must be physically able to operate a variety of machinery and equipment, including computers, typewriters, copiers, calculators, facsimile machines, cameras, etc. Must be physically able to operate a motor vehicle. Requires the ability to exert up to 20 pounds of force occasionally, and/or up to 10 pounds of force frequently, and/or a negligible amount of force constantly to

	2	
	ism	
	our	
Formatted: Left	Ĕ	
	tions	
Formatted: Left	rip	
	Desci	
	cations Director 8.1.2022 (Job Descriptions-Tourism	
	2	
Formatted: Left	202	
Formatted: Centered	2	
	Ś	
	ecto	
Formatted: Indent: Left: 0", First line: 0", Tab s Not at -0.5"	s Dir	
<b>Formatted:</b> Centered, Tab stops: 3", Centered -0.5"	tions	at
Formatted: Left	ica	
	n	
Formatted: Left	Ē	_
	ы	
	D PC	
Formatted: Not Strikethrough	a	_
<u> </u>	ing.	
Formatted: Left, Indent: First line: 0"	ſet	
Formatted: Font: Bold, Underline	arł	_
Formatted: Centered, Indent: First line: 0", Tab -0.5", Left + Not at 3"	it: M	:
Formatted: Left	Jen	
Formatted: Left, Indent: Left: 0", First line: 0"	hr	
Formatted: Left	2	_

move objects. Physical demand requirements are in excess of those for sedentary work. Light Work usually requires walking or standing to a significant degree. However, if the use of arm and/or leg controls requires exertion of forces greater than that for Sedentary Work and the worker sits most of the time, the job is rated for Light Work.

Data Conception: Requires the ability to compare and/or judge the readily observable, functional, structural or composite characteristics (whether similar or divergent from obvious standards) of data, people or things.

Interpersonal Communication: Requires the ability to speak and/or signal people to convey or exchange information. Includes giving instructions, assignments or directions to clients and supporting personnel.

Language Ability: Requires the ability to read a variety of reports, correspondence. Requires the ability to prepare a variety of correspondence, reports, forms, budgets, studies, projects, etc., using prescribed formats and conforming to all rules of punctuation, grammar, diction, and style. Requires the ability to speak before groups of people with poise, voice control and confidence.

Intelligence: Requires the ability to apply principles of logical or scientific thinking to define problems, collect data, establish facts, and draw valid conclusions; to interpret an extensive variety of technical instructions in mathematical or diagrammatic form; and to deal with several abstract and concrete variables.

<u>Verbal Aptitude:</u> Requires the ability to record and deliver information, to explain procedures, to follow oral and written instructions. Must be able to communicate effectively and efficiently in a variety of technical or professional languages, including accounting, engineering, legal, and marketing terminology.

<u>Numerical Aptitude</u>: Requires the ability to utilize mathematical formulas; to add and subtract; multiply and divide; calculate decimals and percentages; interpret graphs.

Form/Spatial Aptitude: Requires the ability to inspect items for proper length, width and shape.

Motor Coordination: Requires the ability to coordinate hands and eyes rapidly and accurately in using office equipment.

<u>Manual Dexterity:</u> Requires the ability to handle a variety of items, such as keyboards, control knobs, toggle switches, levers, etc. Must have minimal levels of eye/hand/foot coordination.

Color Discrimination: Requires the ability to differentiate between colors and shades of color.

Interpersonal Temperament: Requires the ability to deal with people beyond giving and receiving instructions. Must be adaptable to performing under stress and when confronted with persons acting under stress.

<u>Physical Communication:</u> Requires the ability to talk and hear: (Talking: expressing or exchanging ideas by means of spoken words. Hearing: perceiving nature of sounds by ear.) Must be able to communicate via telephone.

#### KNOWLEDGE, SKILLS AND ABILITIES

Considerable knowledge of the methods and techniques used in Internet design, marketing, development, and content management.

Formatted: Left

Ability to create website templates, functioning forms, electronic newsletters, and other media.

Considerable knowledge of the available resources of the County.

Considerable knowledge of general management and business organization principles and practices.

Considerable knowledge of ethical guidelines applicable to the position as outlined by professional standards and/or federal, state and local laws, rules and regulations.

Ability to use common office machines, including computer-driven word processing, spreadsheet and file < maintenance programs.

Ability to exercise considerable independent judgment and discretion in establishing, applying and interpreting policies and procedures.

Ability to effectively express ideas orally and in writing.

Ability to exercise tact, courtesy and firmness when in contact the general public.

Ability to establish and maintain effective working relationships as necessitated by work assignments.

ED: 08/17/2020 (REV BOC)

Formatted: Font: TmsRmn 10pt

Formatted: Left

Formatted: Left, Tab stops: Not at -0.5"



August 1, 2022 Minutes – Regular Meeting of the Board of Commissioners

## WORK SESSION

## 1. 5:00 PM Advisory Boards

Due to the absence of several Commissioners, the Work Session was cancelled.

## 6:00 PM CALL TO ORDER

The Currituck County Board of Commissioners met at 6:00 PM in the Board Meeting Room of the Historic Courthouse, 153 Courthouse Road, Currituck, North Carolina, for a regular meeting.

Attendee Name	Title	Status	Arrived
Michael H. Payment	Chairman	Present	
Paul M. Beaumont	Vice Chairman	Present	
J. Owen Etheridge	Commissioner	Absent	
Mary "Kitty" Etheridge	Commissioner	Absent	
Selina S. Jarvis	Commissioner	Present	
Kevin E. McCord	Commissioner	Present	
Bob White	Commissioner	Absent	

Chairman Payment called the meeting to order.

#### A) Invocation & Pledge of Allegiance

A moment of silence was held in remembrance of Ernie Bowden, a life-long resident of Currituck County and former long-time Commissioner, who recently passed away. Commissioner Jarvis offered the Invocation and led the Pledge of Allegiance.

#### B) Ethics Awareness and Conflict of Interest Reminder

Commissioner Jarvis read the Ethics Awareness and Conflict of Interest Reminder and no conflicts were presented.

## C) Approval of Agenda

Commissioner Beaumont moved to amend the agenda and pulled Consent Agenda Item #4, Dune Walkover Replacement Project, Change Order #2, for separate discussion. Commissioner McCord seconded the motion. The motion carried, 4-0, and the agenda was approved as amended.

8.F.6.1

Approved agenda:

## Work Session

5:00 PM Advisory Boards

## 6:00 PM Call to Order

A) Invocation & Pledge of Allegiance

- B) Ethics Awareness and Conflict of Interest Reminder
- C) Approval of Agenda

#### Public Comment

Please limit comments to matters other than those appearing on this agenda as a Public Hearing. Public comments are limited to 3 minutes.

## **Commissioner's Report**

**County Manager's Report** 

County Attorney's Report

#### Administrative Reports

A) Lifesaving Award Presentation to Corporal Jeremy

#### Evans

#### Public Hearings

 A) Public Hearing Pursuant to NC Gen. Stat. Section 158-7.1 on Proposed Conveyance of a Fee Simple Interest for Lots 8, 9, and 10 at Maple Commerce Park as Shown on a Plat Recorded at Map Book N, Page 2, of the Currituck County Registry

#### New Business

- A) Ordinance Amending Section 10-64 of the Currituck County Code of Ordinances Providing for Issuance of User Permits to County Residents and Property Owners for the Operation of Utility Terrain Vehicles on the Beach
- B) Ordinance Amending the Code of Ordinances by Adding Section 12-70 Providing for the Penalty for Operating Golf Carts on Public Streets and Roads in Violation of Chapter

## 12, Article V, of the Code of Ordinances

## C) Dune Walkover Replacement Project-Change Order #2-Amended, removed from Consent Agenda

## D) Consent Agenda

- 1. Budget Amendments
- 2. Project Ordinance-Maple Community Park Design-Phase III
- 3. Project Ordinance-Streamflow Rehab Assistance Program
- 4. FY 21-22 SETTLEMENT FOR CURRENT & DELINQUENT TAXES FOR YEARS

2012-2021

- 5. Hazard Mitigation Planning Committee Progress Report
- 6. Consideration of Job Descriptions and Revisions
- 7. Records Disposal-Parks and Recreation
- 8. Waiver of Cooperative Extension Auditorium Fees for the Currituck Chamber of Commerce Candidate Forum Event
- 9. Approval Of Minutes-July 18, 2022

## <u>Adjourn</u>

RESULT:	APPROVED [UNANIMOUS]
MOVER:	Paul M. Beaumont, Vice Chairman
SECONDER:	Kevin E. McCord, Commissioner
AYES:	Michael H. Payment, Chairman, Paul M. Beaumont, Vice Chairman, Selina S.
	Jarvis, Commissioner, Kevin E. McCord, Commissioner
ABSENT:	J. Owen Etheridge, Commissioner, Mary "Kitty" Etheridge, Commissioner, Bob
	White, Commissioner

## **PUBLIC COMMENT**

## Please limit comments to matters other than those appearing on this agenda as a Public Hearing. Public comments are limited to 3 minutes.

Chairman Payment introduced the County's new Attorney, Megan Morgan, and welcomed her to the meeting. The Public Comment period was opened.

Cayden Lowe, of Aydlett, thanked Commissioners for their support of the County's 4-H program and announced she will be representing Currituck County as Youth Delegate at this year's North Carolina Association of County Commissioners Annual Conference.

Matt Crook and Kevin Thornton of Texas, representing Leeward Renewable Energy, provided an update on the Oak Trail Solar project to be constructed on Puddin Ridge Road,

Moyock. A timeline for the construction and panel installation was reviewed, and citizens were invited to visit the Oak Trail Solar website for more information.

No others were signed up nor wished to speak and the Public Comment period was closed.

## **COMMISSIONER'S REPORT**

Commissioner Jarvis thanked the Board for allowing her the opportunity to attend the National Association of Counties Annual Conference in Aurora, Colorado. She highlighted the final session that included speaker, Mick Ebeling, discussing innovative, technological devices being developed by his company at little cost. She discussed the reduced speed limit at the south end of the County, recently implemented by the North Carolina Department of Transportation (NCDOT), and encouraged citizens to continue to contact the department about the dangers of the intersection at Caratoke Highway and Edgewater Road, Harbinger. She welcomed Ms. Morgan to the County.

Chairman Payment also addressed recent actions taken by NCDOT including the speed limit reduction on the highway, performing traffic counts, and installing a new traffic signal in Moyock. He thanked the Sheriff's office for their continued patrols and encouraged safe driving on the roadways. He asked citizens to support first responders.

Commissioner Beaumont discussed the role of the Fire and Emergency Medical Services Advisory Board, of which he is a member. He reported on a recent fire in Corolla, and although it was significant and the condominium building was lost, no injuries were reported. He expressed his concern that the hydrant nearest to the building was not operational, but the hydrant was reported to the County in February that repairs were needed. He said the Maritime Museum hours should be amended so the facility can be open seven days a week.

County Manager, Ike McRee, said after learning of the issue the hydrant was checked by staff and was reported as operational. A flow test will be conducted to assess water pressure, and Mr. McRee said he will review his report received earlier in the year that noted any hydrants that were not operational or in need of repair.

Commissioner McCord offered prayers to the family of Ernie Bowden, to Commissioner J. Owen Etheridge, and to Commissioner Mary Etheridge's husband who was recently injured, and he welcomed Ms. Morgan to the County. He said twenty-four speed limit signs were installed to note the reduction on Caratoke Highway at the south end of the County. Commissioner McCord discussed the Corolla fire and the excellent response by the County's first responders. He reported on the success of the Knotts Island Peach Festival over the weekend and announced upcoming events. Commissioner McCord acknowledged the work of first responders and challenged Governor Roy Cooper to install more North Carolina State Troopers in the County.

## COUNTY MANAGER'S REPORT

County Manager, Ike McRee, announced upcoming public meetings that will be held by the Travel & Tourism Department to receive input on a plan to utilize grant funds by constructing a monument commemorating John Jasper White, also known as Currituck Jack, who was an enslaved sailor during the Revolutionary War period. He reported the Internet Technology Department is working to bring things back up after a weekend lightning strike affected equipment at the Corolla Satellite Office. Mr. McRee welcomed Ms. Morgan as County Attorney.

## COUNTY ATTORNEY'S REPORT

Megan Morgan, County Attorney, reported on her first day at the County, which included a review of County litigation. She said she will be attending the upcoming County Attorney Conference, and she looks forward to serving as County Attorney.

## ADMINISTRATIVE REPORTS

## A. Lifesaving Award Presentation to Corporal Jeremy Evans

Commissioner McCord presented Currituck County Sheriff's Office Corporal, Jeremy Evans, with a Lifesaving Award in recognition of his actions that saved the life of a young motorist involved in a major accident on Caratoke Highway. Commissioner McCord introduced the Sheriff and members of the Sheriff's Office in attendance and praised the efforts of Corporal Evans to complete his training to become certified as an Emergency Medical Technician, one of a few Deputies who are certified in that capacity. Commissioner McCord read the Board of Commissioner Resolution honoring his heroic efforts. The victim and her family were present and joined Mr. Evans for photos and words of thanks.

#### RESOLUTION OF THE CURRITUCK COUNTY BOARD OF COMMISSIONERS IN APPRECIATION FOR THE SERVICE OF CORPORAL JEREMY EVANS TO THE CITIZENS OF CURRITUCK COUNTY, NORTH CAROLINA

*WHEREAS*, on May 23, 2022, Currituck County Sheriff Corporal Jeremy Evans responded to an automobile accident in Powells Point, North Carolina, where he found an occupant of the automobile suffering from life threatening injuries; and

*WHEREAS*, Corporal Evans forced his way into the damaged automobile to reach and render lifesaving aid to the injured person until relieved by emergency medical services personnel;

**WHEREAS**, Corporal Evans's immediate and selfless lifesaving actions to another is a credit to him and to the Currituck County Sheriff's office for which the citizens of Currituck County are grateful.

**NOW, THEREFORE, BE IT RESOLVED**, that the Currituck County Board of Commissioners, on behalf of the citizens of Currituck County, acknowledges the lifesaving actions of Corporal Jeremy Evans and extends its appreciation for his dedicated public service.

ADOPTED this 1st day of August 2022.

## PUBLIC HEARINGS

#### A. Public Hearing Pursuant to NC Gen. Stat. Section 158-7.1 on Proposed Conveyance of a Fee Simple Interest for Lots 8, 9, and 10 at Maple Commerce Park as Shown on a Plat Recorded at Map Book N, Page 2, of the Currituck County Registry

County Manager, Ike McRee, reviewed the item with Commissioners regarding the sale of three lots in Maple Commerce Park near the Currituck County airport. The interest party plans to construct aeronautical related facilities. Mr. McRee said the Resolution is the first requirement in the process, with the sale price for the three properties amounting to \$760,000. Staff recommended adoption of the Resolution. Commissioner Beaumont expressed concern with the use of the property, and Mr. McRee said there are restrictive

covenants that spell out both allowable and prohibited uses of property in Maple Commerce Park.

Chairman Payment opened the Public Hearing. There were no speakers and the Public Hearing was closed.

Commissioner McCord moved for approval. Chairman Payment seconded the motion. The motion carried, 4-0.

## RESOLUTION OF THE BOARD OF COMMISSIONERS FOR CURRITUCK COUNTY, NORTH CAROLINA AUTHORIZING SALE OF PROPERTY HELD FOR ECONOMIC DEVELOPMENT PURPOSES PURSUANT TO SECTION 158-7.1 OF THE GENERAL STATUTES OF NORTH CARLINA

WHEREAS, N.C. Gen. Stat. §158-7.1 authorizes a county to undertake an economic development project by conveying property to a company to cause the company to locate or expand its operations within the county; and

WHEREAS, Currituck County is the owner and developer of Maple Commerce Park, Lot 8, which is a 5.49-acre tract, more or less, Lot 9, which is a 24.51-acre tract, more or less; and Lot 10, which is a 4.81-acre tract, more or less; and

WHEREAS, Currituck County and Lyn Van Lurette, LLC are engaging in negotiation for the conveyance of Maple Commerce Park Lots 8, 9 and 10, to the end that Lyn Van Lurette, LLC may construct improvements on the tracts under a Purchase and Sale Agreement to be further negotiated and approved by the Currituck County Board of Commissioners; and

WHEREAS, the Currituck County Board of Commissioners has held a public hearing to consider whether to approve conveyance of Maple Commerce Park Lots 8, 9 and 10 to Lyn Van Lurette, LLC upon the Currituck County Board of Commissioners' approval of a Purchase and Sale Agreement.

NOW, THEREFORE, BE IT RESOLVED by the Currituck County Board of Commissioners that:

Section 1. The Chairman of the Board of Commissioners and the County Manager are authorized, upon approval of a Purchase and Sale Agreement by the Currituck County Board of Commissioners, to execute the necessary documents to convey to Lyn Van Lurette LLC the real property more particularly described as follows:

All of those parcels of land described as "Lot 8", "Lot 9" and "Lot 10" on a map or plat entitled "Maple Commerce Park, Maple, North Carolina, Crawford Township, Currituck County" prepared by Hyman & Robey, PC, July 25, 2013 and recorded in Plat Cabinet N, Page 2 of the Currituck County Registry which map or plat is incorporated herein by reference as if fully set out. Section 2. The conveyance of Maple Commerce Park Lots 8, 9 and 10 is expected to enhance the local economy, promote business and result in the creation of jobs in Currituck County.

Section 3. As consideration for the conveyance of Maple Commerce Park Lots 8, 9 and 10 Lyn Van Lurette LLC will pay \$760,000.00 at closing. Improvement to the tracts is expected to generate property tax revenues, when combined with consideration paid at closing, in an amount that will return to the county the appraised tax value of the tracts in the total amount of \$760,000.00.

Section 4. This resolution is effective upon its adoption and supersedes any prior or conflicting resolution.

ADOPTED the 1st day of August, 2022.

RESULT:	APPROVED [UNANIMOUS]
MOVER:	Kevin E. McCord, Commissioner
SECONDER:	Michael H. Payment, Chairman
AYES:	Michael H. Payment, Chairman, Paul M. Beaumont, Vice Chairman, Selina S.
	Jarvis, Commissioner, Kevin E. McCord, Commissioner
ABSENT:	J. Owen Etheridge, Commissioner, Mary "Kitty" Etheridge, Commissioner, Bob
	White, Commissioner

## **NEW BUSINESS**

#### A. Ordinance Amending Section 10-64 of the Currituck County Code of Ordinances Providing for Issuance of User Permits to County Residents and Property Owners for the Operation of Utility Terrain Vehicles on the Beach

County Manager, Ike McRee, reviewed the ordinance language that will now provide the ability for Currituck County residents and property owners to operate Utility Terrain Vehicles (UTVs) with an ATV permit. The absence of several Commissioners will require a second reading of the Ordinance due to the inability to receive a unanimous vote of members. Commissioner McCord said he would like to address other amendments to Ordinances that are needed so the County is prepared for the 2023 season.

Commissioner Jarvis moved for approval and Commissioner McCord seconded the motion. The motion carried, 4-0, and the Ordinance passed the first reading.

8.F.6.1

RESULT:	ORDINANCE PASSED FIRST READING [UNANIMOUS]Next: 8/15/2022 6:00 PM
MOVER:	Selina S. Jarvis, Commissioner
SECONDER:	Kevin E. McCord, Commissioner
AYES:	Michael H. Payment, Chairman, Paul M. Beaumont, Vice Chairman, Selina S.
	Jarvis, Commissioner, Kevin E. McCord, Commissioner
ABSENT:	J. Owen Etheridge, Commissioner, Mary "Kitty" Etheridge, Commissioner, Bob White, Commissioner

# B. Ordinance Amending the Code of Ordinances by Adding Section 12-70 Providing for the Penalty for Operating Golf Carts on Public Streets and Roads in Violation of Chapter 12, Article V, of the Code of Ordinances

County Manager, Ike McRee, reviewed the revised language to include a specific penalty for the operation of golf carts on public streets and roads in Corolla. Mr. McRee said the change is needed due to modifications to North Carolina statutes that now require a penalty provision to be included in applicable sections of the County Code of Ordinances.

Commissioner Beaumont moved for approval. Commissioner Jarvis seconded the motion. The motion carried, 4-0. The ordinance will return for a second reading due to the inability to receive a unanimous vote. Commissioners discussed concerns with illegal parking and the need to require a vehicle identifier for golf carts.

RESULT:	ORDINANCE PASSED FIRST READING [UNANIMOUS]Next: 8/15/2022 6:00 PM
MOVER:	Paul M. Beaumont, Vice Chairman
SECONDER:	Selina S. Jarvis, Commissioner
AYES:	Michael H. Payment, Chairman, Paul M. Beaumont, Vice Chairman, Selina S. Jarvis, Commissioner, Kevin E. McCord, Commissioner
ABSENT:	J. Owen Etheridge, Commissioner, Mary "Kitty" Etheridge, Commissioner, Bob White, Commissioner

#### C. Dune Walkover Replacement Project-Change Order #2

At the request of Commissioner Beaumont, County Manager, Ike McRee, reviewed the reason for the change order that resulted in additional charges and discussed construction delays due to challenges receiving materials. Mr. McRee said he will follow up on the projects and provide Commissioners with a completion time for the Dolphin and Coral walkovers.

Discussion concluded and Commissioner Beaumont moved for approval. Commissioner McCord seconded the motion. The motion carried, 4-0.

RESULT:	APPROVED [UNANIMOUS]
MOVER:	Paul M. Beaumont, Vice Chairman
SECONDER:	Kevin E. McCord, Commissioner
AYES:	Michael H. Payment, Chairman, Paul M. Beaumont, Vice Chairman, Selina S. Jarvis, Commissioner, Kevin E. McCord, Commissioner
ABSENT:	J. Owen Etheridge, Commissioner, Mary "Kitty" Etheridge, Commissioner, Bob White, Commissioner

## D) Consent Agenda

Commissioner Beaumont moved for approval of the Consent Agenda. Commissioner Jarvis seconded the motion. The motion carried, 4-0.

RESULT:	APPROVED [UNANIMOUS]
MOVER:	Paul M. Beaumont, Vice Chairman
SECONDER:	Selina S. Jarvis, Commissioner
AYES:	Michael H. Payment, Chairman, Paul M. Beaumont, Vice Chairman, Selina S.
	Jarvis, Commissioner, Kevin E. McCord, Commissioner
ABSENT:	J. Owen Etheridge, Commissioner, Mary "Kitty" Etheridge, Commissioner, Bob
	White, Commissioner

## 1. Budget Amendments

				Debit		Credit
Account Number		Account Description		ase Revenue or ase Expense		rease Revenue or ecrease Expense
52606-545005		Streamflow Rehab Assistance 2023	\$	248,000		
52330-448205		StrRAP Grant 22-080-4002			\$	248,000
			\$	248,000	\$	248,000
Explanation:	St	ulti-year Grants - Soil Conservation (5260 reamflow Rehab Assistance Program (Si rough December 31, 2024. This is 100%	RAP) awa	arded for the grant	period	d August 1, 2022
Net Budget Effe	ct:	Multi-year Grants (52) - Increased by \$2	248,000.			

8.F.6.1

				Debi	t		С	redit
	-		De	croaso Re	Nenue or	h	orease	Revenue or
Account Numbe	r	Account Description	Decrease Revenue or Increase Expense			_		e Expense
	<u> </u>				<u>Aponoo</u>		2001040	
10460-557100		Software License Fee	\$		500			
10460-516400		Equipment Maintenance				9	5	500
						-		
			\$		500	4	6	500
Explanation:	P	ublic Works (10460) - Transfer b	oudget	ed funds	to purchase	Aut	odesk S	Software.
Net Budget Effe	ect:	Operating Fund (10) - No char	nge.		Debit			Credit
					Debit			Cleuit
					e Revenue or			e Revenue or
Account Number	<u> </u>	Account Description		Increas	se Expense	_	Decrea	ase Expense
50795-590010	(	Community Park Phase III 2023		\$	50,000			
50795-590007		Moyock Park Shingle Landing					\$	50,000
				\$	50,000		\$	50,000
Fundanation	0.00	unte One managed One struction (E	0705)		,			,
Explanation:		unty Governmental Construction (50 ngle Landing project to begin desig						
Net Budget Effect		County Governmental Constructior	(50)	No change	2			
Net Budget Ellet	,L. \		1 (30) -	Debi			С	edit
	_		Decrease Revenue or		Increase Revenue or			
Account Number	<u>r</u>	Account Description	lr	ncrease E	xpense		Decreas	e Expense
10795-590000		Capital Outlay	\$		7,500			
10390-499900		Fund balance appropriated				1	5	7,500
			\$		7,500	9	6	7,500
Explanation:	P	arks & Recreation (10795) - To a	annron	riate funde	s received fro		sale of la	งพท
	_	quipment to be used to purchase	••••					A T V I I
Net Budget Effe	ect:	Operating Fund (10) - Increase	d by S	57,500.				

## 2. Project Ordinance-Maple Community Park Design-Phase III

## COUNTY OF CURRITUCK

Communication: Minutes for August 1, 2022 (Approval Of Minutes-August 1, 2022)

## CAPITAL PROJECT ORDINANCE

BE IT ORDAINED by the Currituck County Board of Commissioners, North Carolina that pursuant to Section 13.2 of Chapter 159 of the General Statutes of North Carolina, the following capital project ordinance is hereby adopted:

**SECTION 1.** The grant project authorized is design of Community Park Phase III, Maple NC.

**SECTION 2.** The following amounts are appropriated for the project:

Streamflow Rehab Assistance Program 2023	\$ 248,000
	\$ 248,000

**SECTION 3.** The following funds are available to complete this project:

StRAP Grant 22-080-4002		\$ 248,000
	-	\$ 248,000

**SECTION 4.** The Finance Director is hereby directed to report, on a quarterly basis, on the financial status of each project element delineated in Section 2 above.

#### SECTION 5. SPECIAL APPROPRIATIONS AND RESTRICTIONS

The Budget Officer is hereby authorized to transfer appropriations within the fund as contained herein under the following conditions:

a. He may transfer amounts between object line items within the fund up to One Thousand dollars (\$1,000).

#### SECTION 6. CONTRACTUAL OBLIGATIONS

The County Manager is hereby authorized to execute contractual documents under the following conditions:

- a. He may execute contracts for construction or repair projects which do not require formal competitive bid procedures.
- b. He may execute contracts for (1) purchases of apparatus, supplies, and materials, or equipment which are within the budgeted departmental appropriations; (2) leases of personal property for a duration of one year or less and within budgeted departmental appropriations; and (3) services which are within budgeted departmental appropriations.

c. He may execute contracts, as the lessor or lessee of real property, which are of a duration of one year or less which are within the budgeted departmental appropriations.

#### SECTION 7. USE OF BUDGET ORDINANCE

The Budget Officer and the Finance Director shall use this capital project ordinance for administration of the budget and for the accounting system.

ADOPTED this 1<sup>st</sup> day of August 2022.

#### 3. Project Ordinance-Streamflow Rehab Assistance Program

## COUNTY OF CURRITUCK CAPITAL PROJECT ORDINANCE

BE IT ORDAINED by the Currituck County Board of Commissioners, North Carolina that pursuant to Section 13.2 of Chapter 159 of the General Statutes of North Carolina, the following capital project ordinance is hereby adopted:

**SECTION 1.** The grant project authorized is Streamflow Rehabilitation Assistance Program (StRAP) Grant 22-080-4002.

**SECTION 2.** The following amounts are appropriated for the project:

Streamflow Rehab Assistance Program 2023	\$ 248,000
	\$ 248,000

**SECTION 3.** The following funds are available to complete this project:

StRAP Grant 22-080-4002	\$	248,000
	 \$	248.000

**SECTION 4.** The Finance Director is hereby directed to report, on a quarterly basis, on the financial status of each project element delineated in Section 2 above.

#### SECTION 5. SPECIAL APPROPRIATIONS AND RESTRICTIONS

The Budget Officer is hereby authorized to transfer appropriations within the fund as contained herein under the following conditions:

a. He may transfer amounts between object line items within the fund up to One Thousand dollars (\$1,000).

#### SECTION 6. CONTRACTUAL OBLIGATIONS

The County Manager is hereby authorized to execute contractual documents under the following conditions:

- a. He may execute contracts for construction or repair projects which do not require formal competitive bid procedures.
- b. He may execute contracts for (1) purchases of apparatus, supplies, and materials, or equipment which are within the budgeted departmental appropriations; (2) leases of personal property for a duration of one year or less and within budgeted departmental appropriations; and (3) services which are within budgeted departmental appropriations.
- c. He may execute contracts, as the lessor or lessee of real property, which are of a duration of one year or less which are within the budgeted departmental appropriations.

#### SECTION 7. USE OF BUDGET ORDINANCE

The Budget Officer and the Finance Director shall use this capital project ordinance for administration of the budget and for the accounting system.

ADOPTED this 1<sup>st</sup> day of August 2022.

- 4. FY 21-22 SETTLEMENT FOR CURRENT & DELINQUENT TAXES FOR YEARS 2012-2021
- 5. Hazard Mitigation Planning Committee Progress Report
- 6. Consideration of Job Descriptions and Revisions
- 7. Records Disposal-Parks and Recreation
- 8. Waiver of Cooperative Extension Auditorium Fees for the Currituck Chamber of Commerce Candidate Forum Event
- 9) Approval Of Minutes-July 18, 2022
  - 1. Minutes for July 18, 2022

#### ADJOURN

#### Motion to Adjourn Meeting

8.F.6.1

There was no further business and Commissioner Beaumont moved to adjourn. Commissioner Jarvis seconded the motion. The motion carried, 4-0, and the meeting of the Board of Commissioners adjourned at 7:01 PM.

RESULT:	APPROVED [UNANIMOUS]
MOVER:	Paul M. Beaumont, Vice Chairman
SECONDER:	Selina S. Jarvis, Commissioner
AYES:	Michael H. Payment, Chairman, Paul M. Beaumont, Vice Chairman, Selina S.
	Jarvis, Commissioner, Kevin E. McCord, Commissioner
ABSENT:	J. Owen Etheridge, Commissioner, Mary "Kitty" Etheridge, Commissioner, Bob
	White, Commissioner



Currituck County Agenda Item Summary Sheet

Agenda ID Number - (ID # 3522)

**Agenda Item Title:** Closed Session Pursuant to G.S. 143-318.11(a)(3) to preserve the attorneyclient privilege; and, G.S. 143-318.11(a)(4) to discuss matters related to the location or expansion of industry or business within the County; and, G.S. 143-318.11(a)(5) to establish or instruct County staff concerning the position to be taken by the County in negotiating the price or other material terms of a contract for purchase of real property, PIN No. 0029000011C0000 located on West Gibbs Road, owned by Jerry L. Old and Juanita F. Pendleton, Trustee, to be used for any governmental purpose.

Submitted By: Leeann Walton - County Manager

Presenter of Item:

Board Action: Discussion

**Brief Description of Agenda Item:** 

Closed session discussion.

Potential Budget Affect: N/A

Is this item regulated by plan, regulation or statute? No

Manager Recommendation: