

SPECIAL FLOOD **Regulatory Floodway** HAZARD AREAS 0.2% Annual Chance Flood Hazard, Areas of 1% Annual Chance Flood with Average Depth Less Than One Foot or With Drainage **Areas of Less Than One Square Mile** *Zone X* Future Conditions 1% Annual **Chance Flood Hazard** *Zone X* OTHER AREAS OF Area with Reduced Flood Risk due to Levee FLOOD HAZARD **See Notes** Zone X Areas Determined to be Outside the **AREAS 0.2%** Annual Chance Floodplain Zone X ----- Channel, Culvert, or Storm Sewer Accredited or Provisionally Accredited Levee, Dike, or Floodwall **GENERAL STRUCTURES** Non-accredited Levee, Dike, or Floodwall

## North Carolina Geodetic Survey bench mark

BM5510 🗸  $^{\mathrm{BM5510}} \otimes$  National Geodetic Survey bench mark Contractor Est. NCFMP Survey bench mark **18.2** Cross Sections with 1% Annual Chance **Water Surface Elevation (BFE)** 

(8) - - - - Coastal Transect —--- Coastal Transect Baseline

**Profile Baseline Hydrographic Feature** Limit of Study OTHER **FEATURES Jurisdiction Boundary** 

To determine if flood insurance is available in the community, contact your Insurance agent or call the National Flood Insurance Program at 1-800-638-6620.

Flood Insurance Study (FIS) means an examination, evaluation, and determination of flood hazards, corresponding water surface elevations, flood hazard risk zones, and other flood data in a community issued by the North Carolina Floodplain Mapping Program (NCFMP). The Flood Insurance Study (FIS) is comprised of the following products used together: the Digital Flood Hazard Database, the Water Surface Elevation Rasters, the digitally derived, autogenerated Flood Insurance Rate Map and the Flood Insurance Survey Report. A Flood Insurance Survey is a compilation and presentation of flood risk data for specific watercourses, lakes, and coastal flood hazard areas within a community. This report contains detailed flood elevation data, data tables and FIRM indices. When a flood study is completed for the NFIP, the digital information, reports and maps are assembled into an FIS. Information shown on this FIRM is provided in digital format by the NCFMP. Base map information shown on this FIRM was provided in digital format by the NCFMP. The source of this information can be determined from the metadata available in the digital FLOOD database and in the Technical Support Data Notebook (TSDN).

ACCREDITED LEVEE NOTES TO USERS: If an accredited levee note appears on this panel check with your local community to obtain more information, such as the estimated level of protection provided (which may exceed the 1-percent-annual-chance level) and Emergency Action Plan, on the levee system(s) shown as providing protection. To mitigate flood risk in residual risk areas, property owners and residents are encouraged to consider flood insurance and floodproofing or other protective measures. For more information on flood insurance, interested parties should visit the FEMA Website at https://www.fema.gov/national-flood-insurance-program.

PROVISIONALLY ACCREDITED LEVEE NOTES TO USERS: If a Provisionally Accredited Levee (PAL) note appears on this panel, check with your local community to obtain more information, such as the estimated level of protection provided (which may exceed the 1-percent-annual-chance level) and Emergency Action Plan, on the levee system(s) shown as providing protection. To maintain accreditation, the levee owner or community is required to submit the data and documentation necessary to comply with Section 65.10 of the NFIP regulations. If the community or owner does not provide the necessary data and documentation or if the data and documentation provided indicates the levee system does not comply with Section 65.10 requirements, FEMA will revise the flood hazard and risk information for this area to reflect de-accreditation of the levee system. To mitigate flood risk in residual risk areas, property owners and residents are encouraged to consider flood insurance and floodproofing or other protective measures. For more information on flood insurance, interested parties should visit the FEMA Website at https://www.fema.gov/national-flood-insurance-program.

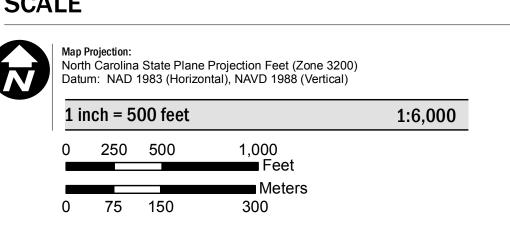
LIMIT OF MODERATE WAVE ACTION NOTES TO USERS: For some coastal flooding zones the AE Zone category has been divided by a Limit of Moderate Wave Action (LiMWA). The LiMWA represents the approximate landward limit of the 1.5-foot breaking wave. The effects of wave hazards between the VE Zone and the LiMWA (or between the shoreline and the LiMWA for areas where VE Zones are not identified) will be similar to, but less severe than those in the VE Zone.

## Limit of Moderate Wave Action (LiMWA)

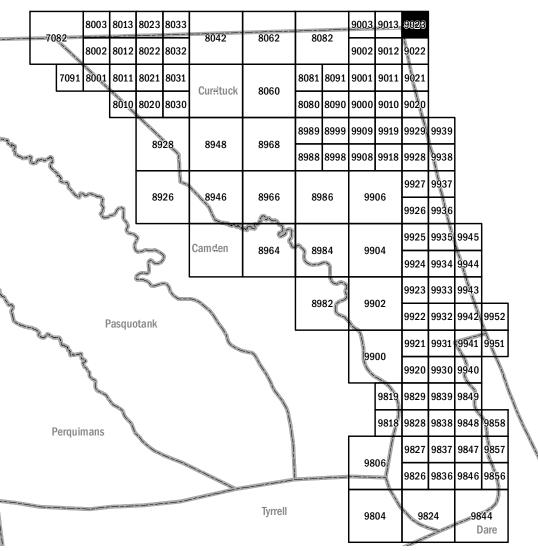
COASTAL BARRIER RESOURCES SYSTEM (CBRS) NOTE

This map may include approximate boundaries of the CBRS for informational purposes only. Flood insurance is not available within CBRS areas for structures that are newly built or substantially improved on or after the date(s) indicated on the map. For more information see http://www.fws.gov/cbra, the FIS Report, or call the U.S. Fish and Wildlife Service Customer Service Center at 1-800-344-WILD.

## 9924 9934 9944 8964 8984 9904 9923 9933 9943 9922 9932 9942 9952 8982 9902 Pasquotank 9921 9931 9941 9951 9818 9828 9838 9848 9858 9827 9837 9847 9857 Perquimans Tyrrell 9804 9824 CBRS Area **Otherwise Protected Area**



## PANEL LOCATOR



**Panel Contains:** 

COMMUNITY

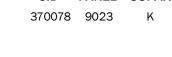
L

Flood

National

CURRITUCK COUNTY

CID PANEL SUFFIX





**VERSION NUMBER** 2.3.3.2 **MAP NUMBER** 3721902300K **MAP REVISED December 21, 2018**